

VEX-BIRA-AR-02 issue date: 18/04/13 issue number 007

Page 1 of 58

[Venus Express]-[SPICAV/SOIR]

To Planetary Science Archive Interface Control Document

VEX_BIRA_AR_02

Issue 007

18 April 2013

Prepared by: Arnaud MAHIEUX

Verified by: Eddy NEEFS

Institute: Belgian Institute for Space Aeronomy

Ringlaan 3 B-1180 Brussels

Belgium



issue date: 18/04/13 issue number 007 Page 2 of 58

Change Log

| Date | Sections Changed | Reasons for Change |
|------------|--|--|
| 20/09/2006 | All | Creation of document from template |
| 2/12/2006 | All | Corrections applied by M. Barthelemy Addition of reference spectra, BROWSE directory, |
| 15/12/2006 | 2.4.5 – 3.1.1.2 2.4.4 | Addition BROWSE directory on PSA level 1B Extended description DOCUMENT directory |
| 17/08/2007 | All | Updating for delivery to ESA |
| 12/10/2007 | 2.3.2.1 – 2.3.2.4 2.4.3.2 – 2.4.3.3 2.4.5 – 3.1.1.1 | Modify some mistakes previously not corrected |
| 21/01/2008 | 2.3.2.2, 2.3.2.3, 2.3.2.4, 2.4.5, 2.4.6, 3.1.3, 3.1.4 Appendix: Content of the directories Appendix: Data product design | Regression files description added, new naming of occultations description, additional wavenumber column |
| 21/04/2008 | All | Reply to peer review RIDs |
| 21/09/2009 | All | Adaptation to new dataset structure (V2.0) |
| 04/05/2011 | 2.3.2.2, 2.3.2.4 | AOTF and Blaze function files |
| 18/04/2013 | All | New format for PSA level 3 files Calibration files updated |



issue date: 18/04/13 issue number 007 Page 3 of 58

Table of Contents

Contents

| 1. Introduction | 4 |
|--|-------------------------|
| 1.1. Purpose and Scope | 4 |
| 1.2. Archiving Authorities | 4 |
| 1.3. Contents | |
| 1.4. Intended Readership | |
| 1.5. Applicable Documents | |
| 1.6. Relationships to Other Interfaces | 5 |
| 1.7. Acronyms and Abbreviations | 5 |
| 1.8. Contact Names and Addresses | 6 |
| 2. Overview of Instrument Design, Data Handling Process and Data Produ | ct7 |
| 2.1. Instrument Design | 7 |
| 2.1.1. Instrument description | |
| 2.1.2. Operational aspects | |
| 2.2. Scientific Objectives | |
| 2.3. Data Handling Process: SPICAV data processing, retrieval algorithms, and de | finitions of data level |
| 2.3.1. SOIR data processing, retrieval algorithms | |
| 2.3.2. Definitions of data levels | |
| 2.4. Overview of Data Products | 21 |
| 2.4.1. Instrument Calibrations | |
| 2.4.2. In-Flight Data Products | 21 |
| 2.4.3. Software | |
| 2.4.4. Documentation | 22 |
| 2.4.5. Quick look products (BROWSE-directory) | 22 |
| 2.4.6. Quick look products (EXTRAS-directory) | |
| 2.4.7. Derived and other Data Products | |
| 2.4.8. Ancillary Data Usage | 24 |
| 2.4.9. Geo index files | |
| 2.5. Standards | 26 |
| 2.5.1. PDS standard | 26 |
| 2.5.2. Time Standards | 26 |
| 2.5.3. Reference Systems | 27 |
| 3. Archive Format and Content | 28 |
| 3.1. Format and Conventions | 28 |
| 3.1.1. Deliveries and Archive Volume Format | 28 |
| 3.1.2. Data Set Name and Data Set ID Formation | |
| 3.1.3. Data Directory Naming Convention | |
| 3.1.4. Filenaming Convention | 36 |
| APPENDIX 1: Content of directories | |
| APPENDIX 2: Data Product Design | |
| Data product design - PSA level 1B | |
| Data product design - PSA level 3 | |
| APPENDIX 3: Label keywords descriptions | 56 |

15



VEX-BIRA-AR-02 issue date: 18/04/13 issue number 007 Page 4 of 58

1. Introduction

1.1. Purpose and Scope

This EAICD (Experimenter to (Science) Archive Interface Control Document) is exclusively dedicated to the SOIR channel of the SPICAV/SOIR instrument on board Venus Express. The purpose of this EAICD is two fold. First it provides users of the SOIR instrument with detailed description of the product and a description of how it was generated, including data sources and destinations. Secondly, it is the official interface between the SOIR instrument team and the archiving authority.

1.2. Archiving Authorities

The Planetary Data System Standard is used as archiving standard by

- NASA for U.S. planetary missions, implemented by PDS
- ESA for European planetary missions, implemented by the Research and Scientific Support Department (RSSD) of ESA

ESA implements an online science archive, the ESA's Planetary Science Archive (PSA),

- to support and ease data ingestion
- to offer additional services to the scientific user community and science operations teams as e.g.:
 - o search queries that allow searches across instruments, missions and scientific disciplines
 - o several data delivery options as
 - direct download of data products, linked files and data sets
 - ftp download of data products, linked files and data sets

The PSA aims for online ingestion of logical archive volumes and will offer the creation of physical archive volumes on request.

1.3. Contents

This document describes the data flow of the SOIR instrument on VENUS EXPRESS from the S/C until the insertion into the PSA. It includes information on how data were processed, formatted, labeled and uniquely identified. The document discusses general naming schemes for data volumes, data sets, data and label files. Standards used to generate the product are explained. Software that may be used to access the product is explained.

The design of the data set structure and the data product is given, with examples in appendix.

1.4. Intended Readership

Any potential user of the SOIR data, and the staff of the archiving authority (Planetary Science Archive, ESA, RSSD, design team).



VEX-BIRA-AR-02 issue date: 18/04/13 issue number 007 Page 5 of 58

1.5. Applicable Documents

| AD1 | VENUX EXPRESS - SPICAV - EAICD (Experiment to (Science) Archive Interface Control Document), Feb 14 2006, issue 00, Maud Barthelemy | SA_VEX_ARCH_001 |
|-----|---|-----------------|
| AD2 | Planetary Data System (PDS) Preparation Workbook Feb 17 1995, version 3, JPL, D-7669, Part 1 | |
| AD3 | Planetary Data System (PDS) Standards Reference, August 1 2003, version 3.6, JPL, D-7669, Part 2 | |
| AD4 | Planetary Science Archive, Experiment Data Release Concept, Technical Proposal | SOP-RSSD-TN015 |
| AD5 | Venus Express - SPICAV (SPICAM-Light + SOIR) - TC & TM parameters and formats related to SOIR | SPV-BIRA-SP-06 |
| AD6 | ROSETTA/MEX/VEX Mission Control System Data Delivery Interface Document (DDID), issue C1 | VEX-ESC-IF-5003 |
| AD7 | VEX BE Soft Reference and User Manual | VEXBErefxxx.doc |
| AD8 | VEX SPICAV Flight User/Operations Manual | SPV-DES-032 |

1.6. Relationships to Other Interfaces

Changes in the standard SOIR data products would require changes to this document.

1.7. Acronyms and Abbreviations

DDS Data Disposition System
DPU Dedicated Processor Unit

EAICD Experimenter to (Science) Archive Interface Control Document

IASB Institut d'Aéronomie Spatiale de Belgique

IKI Institute Kosmitcheski Isledovanie

IR Infra Red

MPS Mission Planning System

N/A Not Applicable

PDS Planetary Data System

PSA Planetary Science Archive

SA Service d'Aéronomie, CNRS

SPICAV Spectroscopy for the Investigation of Characteristics of the Atmosphere of VENUS

SIR SPICAV Sensor IR

SU Sensor Unit



VEX-BIRA-AR-02 issue date: 18/04/13 issue number 007 Page 6 of 58

SUV SPICAV Sensor UV

SOIR Solar Occultation IR sensor

TC Telecommand

TM Telemetry

UV Ultra Violet

1.8. Contact Names and Addresses

Data preparation and final products delivery into the PSA are provided by the SOIR staff at the BIRA-IASB, Brussels, Belgium.

NEEFS Eddy

SPICAV-SOIR Co-Investigator

32 (0) 2 373 03 62 eddy.neefs@bira-iasb.be BIRA

SPICAV-SOIR Project Manager

MAHIEUX Arnaud

SPICAV-SOIR Project Engineer 32 (0) 2 373 67 37 arnaud.mahieux@bira-iasb.be BIRA



VEX-BIRA-AR-02

issue date: 18/04/13 issue number 007 Page 7 of 58

2. Overview of Instrument Design, Data Handling Process and Data Product

2.1. Instrument Design

2.1.1. Instrument description

SOIR is a new compact space borne high resolution spectrometer developed for the ESA Venus Express spacecraft. It operates in the IR wavelength range of 2.325 to $4.25~\mu m$ and measures absorption spectra of minor constituents in Venus' atmosphere. It uses a novel echelle grating with groove density of 4 lines per mm in a Littrow configuration, in combination with an IR Acousto-Optic Tunable Filter for order sorting and an actively cooled HgCdTe Focal Plane Array of 256 by 320 pixels. It is designed to obtain an Instrument Line Profile, full width at half maximum (FWHM), of 0.2~cm-1 and a Sampling Interval of 0.1~cm-1 per pixel over the whole spectral range


The FOV in the spatial direction is limited to 30', in order to avoid solar limb darkening effects (apparent solar diameter at Venus is 44'). For the spectral direction, perpendicular to the spatial direction, the FOV is 2' (good height resolution during the inversion process of the Venus occultation data). Hence, a rectangular field of view of 2' by 30' is defined. The attitude of the VEX spacecraft during an occultation observation is controlled such that the boresight of the SOIR instrument is pointing the Sun and that the long side of the rectangular FOV remains parallel to the planet's limb when altitude of measurement equals 65km.

The mass of SOIR is 6.5 kg and its volume to 414 by 254 by 210 mm³. A periscope-like device is added to the side wall of the instrument, since the VEX solar viewing boresight is at an angle of 60° with respect to the SOIR optical axis. SOIR is thermally qualified for an operational temperature range between -20 °C and +40 °C and a non-operational between -30 °C and +50 °C.



VEX-BIRA-AR-02

issue date: 18/04/13 issue number 007 Page 8 of 58





VEX-BIRA-AR-02 issue date: 18/04/13 issue number 007

Page 9 of 58

Figure 1: Optical layout of SOIR spectrometer

SOIR uses an echelle grating as a diffracting device; this grating type is known to yield high reciprocal dispersion and high throughput in a compact design. Since an echelle, like all gratings, is generating overlapping orders, an order sorting filtering was required, in this case a tunable bandpass filter. Compared to orthogonal cross-dispersion solutions using prisms or low dispersion gratings, this technique allows the imaging of longer spectral lines on the detector and hence a larger binning factor along the lines, which results in higher signal-to-noise ratios. In SOIR the bandpass filter is an Acousto Optical Tunable Filter (AOTF). It has both the advantage of avoiding mechanical moving mechanisms and of a quick random access to any grating order by electronic control. Moreover, by deactivating the AOTF, one can stop all solar input to the spectrometer; this allows measuring a thermal background spectrum that can be subtracted from the observed spectrum.

The spectrometer is composed of three main parts: (a) the front-end part which collects the solar light, defines the FOV and restricts the observed wavelength domain; (b) the spectrometer itself which realizes the free spectral range and the ILP and finally (c) the detector system that records the spectra according to a spectral sampling interval.

Figure 1 shows the lay-out of the SOIR spectrometer. The front-end starts at the AOTF entrance optics (1) that reduce the diameter of the incoming light beam so that it becomes compatible with the AOTF acceptance aperture. In the intermediate image plane of the entrance optics a first diaphragm (2) is placed that limits the FOV to slightly larger than the desired FOV. Then the beam enters the AOTF (3) to filter out unwanted orders. When activated with an RF signal, the AOTF directs the small fraction of the beam that corresponds to the wavelength domain to be analyzed along its optical axis. The AOTF exit optics (4) images the beam on the spectrometer entrance slit (5), which is the entrance aperture for the spectrometer part of the instrument. A collimating lens (6) captures the light passing through the spectrometer entrance slit, collimates and transports it as a parallel beam to the dispersing element (7), the echelle grating located between collimator lens and imaging lens. Finally, the light diffracted by the grating is imaged via a camera lens (8) on the detector (9).

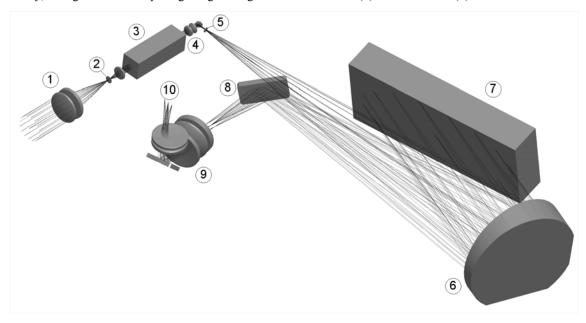


Figure 2: Realistic layout of SOIR optics

In order to obtain a compacted optical scheme for the high-resolution spectrometer part, a quasi-Littrow configuration was selected, in which the function of the collimation lens and of the imaging lens are merged into a single off-axis parabolic mirror. An additional benefit is that no co-alignment of two separate lenses is needed. In the detailed optical scheme and the associated ray tracing scheme, see Figure 2, the main recognizable optical units are: the entrance optics (1), the diaphragm (2), the AOTF (3), the AOTF exit optics (4), the spectrometer slit (5), the off-axis parabolic mirror (6), the echelle grating (7), the folding mirror (8), the detector optics (9) and finally the detector (10).



issue date: 18/04/13 issue number 007 Page 10 of 58

Table 1 gives an overview of the main characteristics of the SOIR instrument.

| | Value or range | Units |
|----------------------------|-----------------|-------------------------|
| Wavelength range | 2.32 to 4.25 | μm |
| Wavenumber range | 2353 to 4310 | cm ⁻¹ |
| Spectral sampling interval | 0.1 | cm ⁻¹ /pixel |
| Instrument Line Profile | 2 (FWHM) | pixels |
| Resolving power | 23200 to 43100 | λ/Δλ=υ/Δυ |
| Spectral field of view | 2 | arc minutes |
| Spatial field of view | 30 | arc minutes |
| Entrance aperture diameter | 20 | mm |
| Mass | 6.5 | kg |
| Dimensions (w/o periscope) | 414 x 254 x 210 | mm ³ |

Table 1: Main characteristics of the SOIR instrument



VEX-BIRA-AR-02 issue date: 18/04/13 issue number 007

Page 11 of 58

2.1.2. Operational aspects

The SOIR instrument executes two operational phases in sequence: pre-cooling phase with duration T1 and observation phase with duration T2 (divided in a series of time equidistant 1 second observations, each composed of a number of spectral recordings packed into a single TM packet, together with housekeeping information related to the observation).

After power-up, 2 types of TC packets are sent to SOIR by the SPICAV DPU: the first type contains all parameters related to the pre-cooling phase of the SOIR detector system and the second type contains all the parameters to define the operation of SOIR observation phase, see Figure 3.

Upon reception of the first TC packet of type 1 the precooling phase is started. During this phase a TC packet of type 1 is sent every second. These packets are invitations to SOIR to send TM packets. Note that in the precooling phase the TM packets do not contain scientific data. Only housekeeping is sent, see Figure 4.

Upon reception of the first TC packet of type 2 the observation phase starts during which every second a TC packet of type 2 is sent to invite SOIR to send TM packets that do contain scientific and housekeeping, see Figure 4.

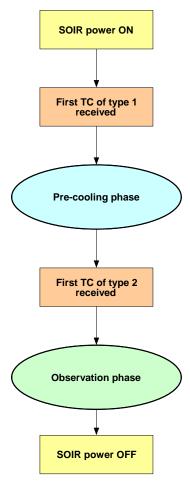


Figure 3: Flow diagram of SOIR operation



issue date: 18/04/13 issue number 007 Page 12 of 58

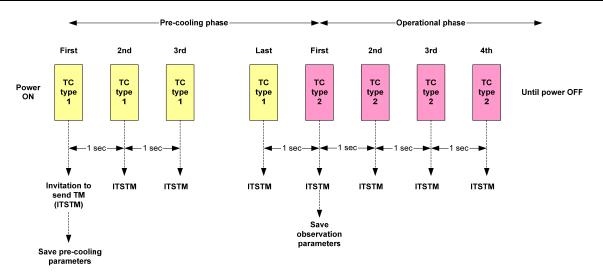


Figure 4: Telecommand and telemetry scheme

Spectra recordings contained within one observation may be taken in either of 3 ways:

AOTF frequency hopping:

During each observation up to 4 random AOTF frequencies (hopping) and hence non-contiguous small wavelength domains are recorded (Figure 5).

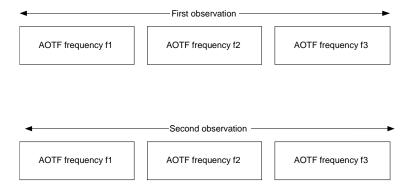


Figure 5: Frequency hopping

• Single parameter stepping:

During each observation a series of up to 4 wavelength domains is recorded. The parameters defining each of the domains are identical, except one which is incremented by a fixed amount from domain to domain. Single parameter stepping can be executed either continuous from one observation to the next or with a reset to a value specified by TC at each observation.

A special case of single parameter stepping is **AOTF frequency stepping** (Figure 6): the AOTF frequency is incremented by a fixed frequency step for each sequential spectral domain, while all other parameters remain unchanged.



issue date: 18/04/13 issue number 007 Page 13 of 58

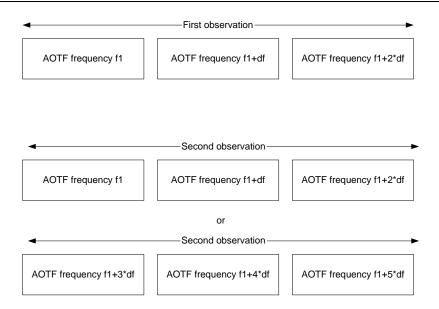


Figure 6: General scheme for frequency stepping

• Automatic window stepping:

The detector is read-out completely by reading sequentially windows of 8 lines. Observations start with the detector window positioned at line 1 and for subsequent observations the window is shifted by 8 lines. In total 32 observations are required to read out the complete detector array (Figure 7).

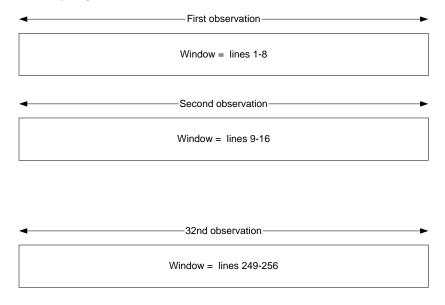


Figure 7: Automatic window stepping



VEX-BIRA-AR-02 issue date: 18/04/13 issue number 007 Page 14 of 58

2.2. Scientific Objectives

The general SPICAV/SOIR scientific objectives are:

Chemistry: Simultaneous measurements of O3 and H2O will allow validating and/or modifying chemistry models, from which will be derived an assessment of the oxidation environment (effect of solar UV, O3, H2O2, O, on minerals and oxidation molecules).

Structure/Dynamics/Meteorology: Vertical profiles of density / temperature (20-160 km) will provide unique information about the global structure and dynamics of the atmosphere, in particular in the altitude region crucial for aerocapture and aerobraking, and a better understanding of meteorological systems.

Clouds/dust/aerosols: Occultation measurements will allow the detection, measurement and characterization of the physical nature of aerosols, dust particles, and their vertical distribution.

Ionosphere/escape rate: Vertical profiling of daylight aeronomic emissions (H, C, O, CO, CO2⁺) will allow to adjust a comprehensive model of the ionosphere, from which an estimate of escape processes may be derived (evolution of the atmosphere), and to study the interaction with the solar wind.

The main SOIR target components are listed in Table 2.

| Species | Spectral range (mm) | Altitude |
|------------------|----------------------|-----------|
| H ₂ O | 2.56 | 60-105 km |
| CO | 2.35 | 60-150 km |
| ocs | 3.44 | 60-80 km |
| H ₂ S | 2.63, 3.7 | 60-80 km |
| HCI | 3.6 | 60-100 km |
| HF | 2 | 60-100 km |
| | | |

Table 2: Main SOIR target components



issue date: 18/04/13 issue number 007 Page 15 of 58

2.3. Data Handling Process: SPICAV data processing, retrieval algorithms, and definitions of data levels

2.3.1. SOIR data processing, retrieval algorithms

The data collected between each switch ON and switch OFF of SOIR is downlinked from the S/C to ESOC and stored on the Data Disposition System (DDS). From there it will be retrieved via ftp and stored at BIRA-IASB.

Data from the DDS-files will be treated and processed at different levels, internal to the BIRA-IASB data collection structure (SOIR internal data levels). Some of these levels will be converted into deliverable PDS format levels.

Retrieval algorithms and software which will be used throughout the processing steps, starting at download from DDS and stepping up from low to high archiving levels are developed at BIRA-IASB in python programming language.

2.3.2. Definitions of data levels

2.3.2.1. SOIR internal data levels

Level 0.0: dds-file

Level 0.1a: SOIR raw data

- source dds file
- <u>product 1</u> raw bin files (pure telemetry)
- product 2 raw csv files with updated time tag information, housekeeping values, TC copy (standard format)
- <u>structure</u> one file per second throughout complete precooling and observation phase
- data contents ADC code afo pixel number

Level 0.1B: SOIR raw data in PDS format (see below)

Level 0.2: SOIR data after correction step 1

- source level 0.1 csv files
- action correct for non-linear detector behaviour
- product csv files (standard format)
- <u>structure</u> one file per second throughout complete precooling and observation phase
- <u>data contents</u> arbitrary signal units afo pixel number

Level 0.3: SOIR data after correction step 2

- source level 0.2 csv files
- action
 - 1. selection of useful observation period: tangent altitude between 60 and 200 km
 - 2. division full sun reference spectrum corrected for linear time dependency of sun intensity due to spacecraft drift (linear regression of reference solar spectrum)
 - 3. faulty pixels treatment
 - 4. pixel-to-wavenumber conversion
 - 5. split each selected file into 4 files (one per order)
 - 6. separate combined sunset + sunrise observations into one sunrise and one sunset
- <u>product 1</u> csv files (standard format)
 - o structure up to 4 files per second for the selected period (up to 4 orders observed per second)
 - o <u>data contents</u> transmission $(0 \le T \le 1)$ afo wavenumber
- <u>product 2</u> file lin regr coeff (csv-format)
 - o <u>data contents</u>: the linear regression coefficients used for the reference solar spectrum for every pixel, for every scanned order, and for every bin



VEX-BIRA-AR-02 issue date: 18/04/13 issue number 007

issue number 007 Page 16 of 58

- <u>calib 1:</u> resolution calibration; one file per binning type
 - o <u>structure:</u> 1 value per order per bin
 - o <u>data contents:</u> single value
- calib 2: AOTF transfer function; one file per binning type
 - o structure: 1 calibration per order per bin
 - o <u>data contents:</u> AOTF transfer function value given afo centered wavenumber, in the range -100 to +100 cm⁻¹ around the maximum of the function (values between 0 and 1)
- <u>calib 3:</u> AOTF tuning function
 - o structure: 1 calibration per bin
 - o <u>data contents:</u> AOTF tuning function values to relate the AOTF frequency to a wavenumber
- calib 4: Blaze function
 - o <u>structure:</u> 1 calibration per order per bin
 - o <u>data contents:</u> Blaze function value given afo center of the order wavenumber, in the -100 to +100 cm⁻¹ around the maximum of the function (values between 0 and 1)

Level 1.0: SOIR calibrated data in PDS format (see below)

Level 2.0: SOIR science data in PDS format (see below)

2.3.2.2. Data levels deliverable to PSA

The internal SOIR levels that are converted into PDS format and deliverable to PSA, are shown in Table 3.

| SOIR LEVEL | CONTENTS | PSA LEVEL | CODMAC | PRODUCT TYPE |
|------------|-----------------|-----------|--------|------------------------------|
| 0.1B | raw data | 1B | 2 | EDR – Experiment Data Record |
| 1.0 | calibrated data | 2 | 3 | RDR – Reduced Data Record |
| 2.0 | science data | 3 | 5 | DDR –Derived Data Record |

Table 3: Conversion between internal SOIR levels and deliverable PSA levels.

Level 0.1B: SOIR raw data in PDS format

- <u>product</u> .TAB files and associated .LBL files
- structure 1 table with science contents + 1 table with additional data (telecommand TC 2)
- science data contents ADC code afo pixel number
- <u>additional data contents</u> telecommand of type 2 (observation phase)

Level 1.0: SOIR calibrated data in PDS format

- product .TAB files and associated .LBL files
- <u>structure</u> up to 4 tables with science contents (1 table per order, containing the transmittance of each order) + 1 tables with additional data (telecommand TC 2, treatment)
- science data contents time, transmission and noise, housekeeping, attitude, regression coefficients defining the linear regression of the full sun spectrum as a function of time, pixel to wavenumber relations
- <u>calibration data contents</u> AOTF frequency to wavenumber calibration per bin, AOTF transfer function per bin per order afo wavenumber, Blaze transfer function per bin per order afo wavenumber, instrument resolution
- <u>additional data contents</u> telecommand of type 2 (observation phase)

Level 2.0: SOIR science data in PDS format

- product TBD
- structure TBD
- science data contents TBD
- additional data contents TBD



VEX-BIRA-AR-02 issue date: **18/04/13**

issue date: **18/04/13** issue number **007 Page 17 of 58**

A description of the data files will be given (per level) in the SOIR_DATAFILE_DESC.TXT file in the DOCUMENT directory.

2.3.2.3. PSA data level 2 construction philosophy

All the data of the observation phase (answers to TC2 type commands) are considered, regardless their scientific usefulness.

Assume the observation phase N_{obs} seconds. Each second an observation is made.

Source files used for level 1b construction are the N_{obs} csv-files at internal SOIR level 0.1.

Directory naming is based on the date of the observation YYYYMMDD, while the filenames contain both date YYYYMMDD and time hhmmss of the observation.

```
../Venus_Express/DATA/L0.1/YYYYMMDD_TCC/tmYYYYMMDDhhmmss.csv
```

with YYYY=year, MM=month, DD=day, hh=hours, mm=minutes, ss=seconds, T=measurement type, CC= chronological measurement number of the day (starting at 1).

T (measurement type) can have the following values:

- * I = Ingress (occultation)
- * E = Egress (occultation)
- * M = Miniscan
- * F = Fullscan (outside atmosphere)
- * A = Fullscan (inside atmosphere)
- * N = Nadir
- * C = Pointing calibration

Example: Sept 12th 2006, MTP 05, Occultation 13

```
\underline{Observation\ phase}{:}\ N_{obs} = 593\ \text{- start}\ 3h04'21" - end\ 3h14'13";
```

```
.../Venus_Express/DATA/L0.1/20060912_I01/tm20060912030421.csv
...
.../Venus_Express/DATA/L0.1/20060912_I01/tm20060912031413.csv
```

From these (N_{obs}) source files the PSA data level 1b is constructed resulting in 1 science data table and 2 additional data tables (each table with its associated PDS label). All tables are in ASCII-format. The directory structure and file naming convention and the file contents are discussed in detail further on. Hence the PDS data set for one occultation consists of:

1 science data table and 1 associated label containing time, spectra and housekeeping data:

```
./VEX-Y_V-SPICAV-2-SOIR-V3.0/DATA/YYYYMMDD_TCC/YYYYMMDD_TCC_OBS.TAB
./VEX-Y_V-SPICAV-2-SOIR-V2.0/DATA/YYYYMMDD_TCC/YYYYMMDD_TCC_OBS.LBL
```

1 additional data table for "telecommand 2" (TC2 suffix) and its associated label:

```
./VEX-Y_V-SPICAV-2-SOIR-V2.0/DATA/YYYYMMDD_TCC/YYYYMMDD_TCC_TC2.TAB
./VEX-Y_V-SPICAV-2-SOIR-V2.0/DATA/YYYYMMDD_TCC/YYYYMMDD_TCC_TC2.LBL
```



issue date: 18/04/13 issue number 007 Page 18 of 58

with YYYY=year, MM=month, DD=day, T=measurement type, CC= chronological measurement number of the day (starting at 1).

Example: Sept 12th 2006, MTP 05, Occultation 13

- ../VEX-Y_V-SPICAV-2-SOIR-V2.0/DATA/20060912_I01/20060912_I01_OBS.TAB
- ../VEX-Y_V-SPICAV-2-SOIR-V2.0/DATA/20060912_I01/20060912_I01_OBS.LBL
- ../VEX-Y_V-SPICAV-2-SOIR-V2.0/DATA/20060912_I01/20060912_I01_TC2.TAB
- ../VEX-Y_V-SPICAV-2-SOIR-V2.0/DATA/20060912_I01/20060912_I01_TC2.LBL

The science data tables contain all information that can be catalogued per second: time, spectrum, housekeeping. One column is added to distinguish precooling from observation phase data. Its format is shown in Table 4.

| C_1 | | | C_2 | | | | C ₉ | | | C_{10} | |
|-------|------|----------------|------------------|--|-----------|------------------|----------------|------------------|--------------|----------|-----------------|
| | time | | bin ₀ | | | bin ₇ | | | housekeeping | | |
| T_1 | | T ₄ | I_1 | | I_{320} | I_1 | | I ₃₂₀ | H_1 | | H ₁₆ |

Table 4: PSA level 1B science data table - TAB-file format

C_i (i=1 to 11) are 11 columns

- $C_1 = 4$ time items T_s (s=1 to 4) corresponding to the time stamps within 1 second observation (format "2006-08-09T01:30:53.000") (4 x 23 bytes, type *character*)
- C_3 to $C_{10} = 8$ spectrum bins (bin₀ through bin₇) each bin consisting of 320 items I_j (j=1 to 320) corresponding to pixel_i (8 x 320 x 10 bytes, type *ASCII_integer*)
- $C_{11} = 16$ housekeeping items H_k (k=1 to 16) (16 x 11 bytes, type ASCII_real)

The tables contain Npre + Nobs rows. See appendix 2 for column contents details.

The additional data tables for the SOIR telecommand of type 2 (issued to start the observation phase) has the format shown in Table 5.

| C ₁ | C_2 |
|----------------------------|-----------------------------|
| telecommand parameter name | telecommand parameter value |

Table 5: PSA level 1B additional data table for TC2 – TAB-file format

- C_1 = name of the telecommand parameter (e.g. dpss, aofs1, deit3, ...) (8 bytes, type character)
- C_2 = value of the telecommand (8 bytes, type *ASCII_integer*)

The TC2 table contains 31 rows.

2.3.2.4. PSA data level 3 construction philosophy

Only the "useful" part (= the actual occultation) of the observation phase is considered.

Assume a certain occultation containing N observations (= N seconds) at the internal SOIR level 0.3.



VEX-BIRA-AR-02

issue date: 18/04/13 issue number 007 Page 19 of 58

Assume that in each observation (each second) spectra from P orders are registered. N is typically around 120, P can vary from 1 to 4.

Directory naming is based on the date of the observation YYYYMMDD, while the filenames contain both date YYYYMMDD and time hhmmss of the observation.

Source files used for level 2 construction are the N x P internal level 0.3 science csy-files

- ../Venus_Express/DATA/L0.3/YYYYMMDD_TCC/tmYYYYMMDDhhmmss_orderxxxD.csvthe corresponding attitude csv-file
- ../Venus_Express/DATA/ATT/YYYYMMDD_TCC/YYYYMMDD_TCC_qqqq.csv

and the corresponding regression coefficient file of the full sun spectrum

../Venus_Express/DATA/L0.3/YYYYMMDD_TCC/lin_regr_coeff.csv

with YYYY=year, MM=month, DD=day, hh=hours, mm=minutes, ss=seconds, T=measurement type, CC=chronological mesurement number of the day (starting at 1), xxx=order number, D a letter present in case a given order has been scanned more than once during the occultation (not always present) and qqqq=orbit number.

Example: Sept 12th 2006, MTP 05, Orbit 144, Ingress, Occultation 13, P = 4 (orders per observation)

```
Observation (second) N = 1 (3h07'57")
../Venus_Express/DATA/L0.3/20060912_I01/tm20060912030757_order126.csv
../Venus_Express/DATA/L0.3/20060912_I01/tm20060912030757_order127.csv
../Venus_Express/DATA/L0.3/20060912_I01/tm20060912030757_order128.csv
../Venus_Express/DATA/L0.3/20060912_I01/tm20060912030757_order129.csv
...
Observation (second) N = 110 (3h09'46")
.../Venus_Express/DATA/L0.3/20060912_I01/tm20060912030946_order126.csv
../Venus_Express/DATA/L0.3/20060912_I01/tm20060912030946_order127.csv
../Venus_Express/DATA/L0.3/20060912_I01/tm20060912030946_order128.csv
../Venus_Express/DATA/L0.3/20060912_I01/tm20060912030946_order128.csv
../Venus_Express/DATA/L0.3/20060912_I01/tm20060912030946_order129.csv
```

From these (N x P + 1) source files the PSA data level 2 is constructed resulting in P science data tables and 1 additional data tables (each table with its associated PDS label). All tables are in ASCII-format. The directory structure and file naming convention and the file contents are discussed in detail further on. Hence the PDS data set for one occultation consists of:

P science data tables and P associated labels containing time, spectra, housekeeping and attitude data

```
../VEX-Y_V-SPICAV-3-SOIR-V2.0/DATA/YYYYMMDD_TCC/YYYYMMDD_TCC_xxx.TAB
../VEX-Y_V-SPICAV-3-SOIR-V2.0/DATA/YYYYMMDD_TCC/YYYYMMDD_TCC_xxx.LBL
```

with YYYY=year, MM=month, DD=day, T=measurement type, CC=chronological mesurement number of the day (starting at 1), xxx=order number.

Example: Sept 12th 2006, MTP 05, Orbit 144, Occultation 13, P = 4 (orders per observation)

```
../VEX-Y_V-SPICAV-3-SOIR-V2.0/DATA/20060912_I01/20060912_I01_126.TAB
../VEX-Y_V-SPICAV-3-SOIR-V2.0/DATA/20060912_I01/20060912_I01_126.LBL
../VEX-Y_V-SPICAV-3-SOIR-V2.0/DATA/20060912_I01/20060912_I01_127.TAB
```



VEX-BIRA-AR-02

issue date: 18/04/13 issue number 007 Page 20 of 58

../VEX-Y_V-SPICAV-3-SOIR-V2.0/DATA/20060912_I01/20060912_I01_127.LBL
../VEX-Y_V-SPICAV-3-SOIR-V2.0/DATA/20060912_I01/20060912_I01_128.TAB
../VEX-Y_V-SPICAV-3-SOIR-V2.0/DATA/20060912_I01/20060912_I01_128.LBL
../VEX-Y_V-SPICAV-3-SOIR-V2.0/DATA/20060912_I01/20060912_I01_129.TAB
../VEX-Y_V-SPICAV-3-SOIR-V2.0/DATA/20060912_I01/20060912_I01_129.LBL

The science data tables contain all information that can be catalogued per second per bin in the observation for one specific order time, spectrum, housekeeping, attitude of the S/C. It has the format shown in Table 6.

| C_1 | C_2 | C_3 | C ₄ | | C ₅ | | | C ₆ | | | C ₇ | | | C ₈ | | | |
|-------|-------|---------|----------------|-----|-----------------|-------|-------------------|----------------|-----------------------|-----|----------------|-------|-----|------------------|-------|--|-----------------|
| time | bin | binning | attitude | | instrumental | | wavenumber calib. | | transmittance & noise | | housekeeping | | | | | | |
| | | | \mathbf{A}_1 | ••• | A ₁₂ | I_1 | ••• | I_3 | \mathbf{W}_1 | ••• | W_5 | I_1 | ••• | I ₆₄₀ | H_1 | | H ₁₆ |

Table 6: PSA level 2 science data table - TAB-file format

C_i (i=1 to 8) are 8 sets of columns

- C_1 = time stamp corresponding to the order in the filename (format "2006-08-09T01:30:53.000") (23 bytes, type *character*)
- $C_2 = bin number (type ASCII_INTEGER)$
- C_3 = number of detector binned (type *ASCII_INTEGER*)
- $C_4 = 12$ attitude data A_m (m=1 to 12) (22 x 14 bytes, type ASCII_REAL)
- $C_5 = 3$ instrumental data I_m (m=1 to 3) (22 x 14 bytes, type ASCII_INTEGER)
- C₆ = 5 wavenumber calibration coefficients for the 4th order polynomials, with W_j (j=1 to 10) corresponding to polynomial coefficients (5 x 14 bytes, type *ASCII_REAL*)
- C_7 = spectrum and noise, consisting of 2 x 320 items I_i (j=1 to 620) (320 x 10 bytes, type ASCII_real)
- $C_8 = 16$ housekeeping items H_k (k=1 to 16) (16 x 11 bytes, type ASCII_real)

See appendix 2 for column contents details.

2.3.2.5. PSA data level 5 construction philosophy

Not used for SOIR.



VEX-BIRA-AR-02 issue date: 18/04/13 issue number 007

Page 21 of 58

2.4. Overview of Data Products

2.4.1. Instrument Calibrations

All information about calibration is related to the flight model. Information needed to calibrate the SOIR data will be given in the SOIR_CALIBRATION_DESC.DOC file in the DOCUMENT directory. It also describes the contents of the CALIB directory. These documents explain how the in-flight calibration is done for the observations with the SOIR sensors. The software used to apply these calibrations is described in the SOIR_CALIBRATION_SOFTWARE.TXT document in the DOCUMENT directory. An article on SOIR calibration (published in Applied Optics) is also part of the DOCUMENT directory.

2.4.2. In-Flight Data Products

During the active mission SOIR data from the CRUISE and NOMINAL phases will be collected. A SOIR data set will be defined for each data product level.

2.4.3. Software

The SOIR data pass through a number of different software filters, written in the python and Matlab programming languages.

2.4.3.1. Extraction from DDS - level 0.1 creation

After extraction from the VEX DDS the SOIR data file is loaded into a software tool with several functions

- graphical presentation of scientific data contents, second per second
- graphical presentation of intensity profile throughout complete observation
- graphical presentation of housekeeping values
- conversion of raw DDS data to internal SOIR level 0.1 data (csv-files). Also .bin- and/or .png-files can be created upon demand

2.4.3.2. Level 0.2 and 0.3 creation

The level 0.1 .csv-files are used to produce level 0.2 csv-files which contain data that are corrected for the non-linearity of the detector response. No input parameters are needed. The file conversion is strictly one to one (same number of files on level 0.2 as on level 0.1). This production is done from *python* code.

The level 0.2 .csv-files are used to produce level 0.3 csv-files which contain data that are wavenumber calibrated (pixel number converted to wavenumber) and that have been scaled with respect to the intensity level of the full solar spectrum (reference). This production is done from *python* code.

2.4.3.3. PDS file creation

The internal SOIR level 0.1 .csv-files are transformed (without modification to the scientific contents) into PDS format files corresponding to the PSA level 1B.

The internal SOIR level 0.3 .csv-files are transformed into PDS format files corresponding to the PSA level 3.

Geometric attitude files (one file per observation) are generated with dedicated software using SPICE routines and SPICE kernels. These files are used to extract the relevant attitude parameters (corresponding to the zone of interest of the observation), which are then inserted in the level 1.0 (PSA level 2) data files.



VEX-BIRA-AR-02 issue date: 18/04/13 issue number 007

Page 22 of 58

Relevant calibration software will be archived in the DOCUMENT directory (since the software modules are not compliant with the PSA prescription rules, hence can not be placed in the SOFTWARE directory).

Information needed to read the data files will be given in the SOIR_DATAFILE_DESC.TXT file in the DOCUMENT directory.

The SPICAV SOIR data can be read using the new version SBN (Small Bodies Node) software written in IDL as available for download in April 2005 from http://pdssbn.astro.umd.edu/nodehtml/software.shtml.

2.4.4. Documentation

This document (EAICD) will be provided in the DOCUMENT directory in PDF and ASCII format.

The SPICAV Flight User Manual (FUM) and other technical document which could be helpful to use data will be provided in the DOCUMENT directory in PDF or Microsoft Word format.

The following SPICAV documents will be present in the DOCUMENT directory of each archive volume

- INSTRUMENT DESC.TXT: this document contains a description of the SOIR instrument.
- SOIR_DATAFILE_DESC.TXT: this document contains a description of the SOIR data files of all PSA levels.
- SOIR_CALIBRATION_DESC.DOC: this document describes the calibration of the SOIR data on the 1.0 level (PSA level 2).
- INSTRUMENT_MODE_DESC.TXT: this document describes the different operating mode of the SOIR spectrometer.
- SOIR_DATA_QUALITY_DESC.TXT: this document gives for each product an overview of the quality checks and parameters.
- SOIR_CALIBRATION_SOFTWARE.TXT: this document describes the software used to calibrate the SOIR data (go from raw PSA level 1B to calibrated PSA level 2 data)

The following RSSD documents will be present in the DOCUMENT directory of each archive volume

- OBSERVATION_TYPE_DESC.TXT: this document gives the definition of the OBSERVATION_TYPE keyword values.
- VEX_ORIENTATION_DESC.TXT: this document describes the convention used to describe the VEX orientation
- VEX_POINTING_MODE_DESC.TXT: this document describes the values for the SPACECRAFT POINTING MODE keyword
- VEX_SCIENCE_CASE_ID_DESC.TXT: this file describes 10 typical VEX modes of observations, called "science cases".

2.4.5. Quick look products (BROWSE-directory)

Users of the SOIR archive can make use of the BROWSE directory to have a quick look into the available data products. The structure and naming conventions for the BROWSE directory are completely identical to that of the DATA directory.

PSA LEVEL 2

For each observation the following product is available in the BROWSE directory

1 jpeg file (.JPG) and its associated label containing an intensity plot of the observation



VEX-BIRA-AR-02

issue date: 18/04/13 issue number 007 Page 23 of 58

```
\verb|.../VEX-Y_V-SPICAV-2-SOIR-V2.0/BROWSE/YYYYMMDD\_TCC/YYYYMMDD\_TCC\_INT.JPG| \\
```

Example Sept 12th 2006, MTP 05, Orbit 144, Occultation 13, P = 4 (orders per observation)

```
../VEX-Y_V-SPICAV-2-SOIR-V2.0/BROWSE/20060912_I01/20060912_I01_INT.JPG
```

../VEX-Y_V-SPICAV-2-SOIR-V2.0/BROWSE/20060912_I01/20060912_I01_INT.LBL

PSA LEVEL 3

For each observation the following products are available in the BROWSE directory (assuming P is the number of orders measured in that observation)

P jpeg files (.JPG) and P associated labels containing an overview picture of all spectra taken in a given order during the observation plus 1 jpeg file (.JPG) containing the overall intensity plot of the observation (intensity in each bin afo time).

```
../VEX-Y_V-SPICAV-3-SOIR-V2.0/BROWSE/YYYYMMDD_TCC/YYYYMMDD_TCC_xxx.JPG
```

```
../VEX-Y_V-SPICAV-3-SOIR-V2.0/BROWSE/YYYYMMDD_TCC/YYYYMMDD_TCC_xxx.LBL
```

```
../VEX-Y_V-SPICAV-3-SOIR-V2.0/BROWSE/YYYYMMDD_TCC/YYYYMMDD_TCC_INT.JPG
```

with YYYY=year, MM=month, DD=day, T=measurement type, CC=chronological mesurement number of the day (starting at 1), xxx=order number.

Example Sept 12th 2006, MTP 05, Orbit 144, Occultation 13, P = 4 (orders per observation)

```
../VEX-Y_V-SPICAV-3-SOIR-V2.0/BROWSE/20060912_I01/20060912_I01_126.JPG
```

```
../VEX-Y_V-SPICAV-3-SOIR-V2.0/BROWSE/20060912_I01/20060912_I01_126.LBL
```

../VEX-Y_V-SPICAV-3-SOIR-V2.0/BROWSE/20060912_I01/20060912_I01_127.LBL

../VEX-Y_V-SPICAV-3-SOIR-V2.0/BROWSE/20060912_I01/20060912_I01_128.JPG

../VEX-Y_V-SPICAV-3-SOIR-V2.0/BROWSE/20060912_I01/20060912_I01_128.LBL

../VEX-Y_V-SPICAV-3-SOIR-V2.0/BROWSE/20060912_I01/20060912_I01_129.JPG

../VEX-Y_V-SPICAV-3-SOIR-V2.0/BROWSE/20060912_I01/20060912_I01_129.LBL

```
../VEX-Y_V-SPICAV-3-SOIR-V2.0/BROWSE/20060912_I01/20060912_I01_INT.JPG
```

```
../VEX-Y_V-SPICAV-3-SOIR-V2.0/BROWSE/20060912_I01/20060912_I01_INT.LBL
```

In the INDEX directory a BROWSE_INDEX .TAB-file and associated .LBL-file describe the contents of the BROWSE directory. Note that the last column of the BROWSE_INDEX refers to the fact whether a file in the BROWSE directory has a PRIMARY or SECONDARY status. Distinction is needed since the BROWSE directory contains 2 types of files each pointing to the same data source.

2.4.6. Quick look products (EXTRAS-directory)

Some extra quick look products are also produced. They concern the same figures as the ones described in the BROWSE directory, but they are presented as animated GIF files.

^{../}VEX-Y_V-SPICAV-2-SOIR-V2.0/BROWSE/YYYYMMDD_TCC/YYYYMMDD_TCC_INT.LBL

^{../}VEX-Y_V-SPICAV-3-SOIR-V2.0/BROWSE/YYYYMMDD_TCC/YYYYMMDD_TCC_INT.LBL



VEX-BIRA-AR-02 issue date: **18/04/13**

issue number 007
Page 24 of 58

P animated gif files (.GIF) and P associated labels containing an measurement by measurement animation of all spectra taken in a given order during the observation

- ../VEXSPI_1003_2/BROWSE/YYYYMMDD_TCC/YYYYMMDD_TCC_xxx_ANIM.GIF ../VEXSPI_1003_2/BROWSE/YYYYMMDD_TCC/YYYYMMDD_TCC_xxx_ANIM.LBL
- with YYYY=year, MM=month, DD=day, T=measurement type, CC=chronological mesurement number of the day (starting at 1), xxx=order number.

Example Sept 12^{th} 2006, MTP 05, Orbit 144, Occultation 13, P = 4 (orders per observation) .../VEX-Y_V-SPICAV-3-SOIR-V2.0/EXTRAS/20060912_I01/20060912_I01_126_ANIM.GIF

```
../VEX-Y_V-SPICAV-3-SOIR-V2.0/EXTRAS/20060912_I01/20060912_I01_126_ANIM.LBL
../VEX-Y_V-SPICAV-3-SOIR-V2.0/EXTRAS/20060912_I01/20060912_I01_127_ANIM.GIF
```

../VEX-Y_V-SPICAV-3-SOIR-V2.0/EXTRAS/20060912_I01/20060912_I01_127_ANIM.LBL

../VEX-Y_V-SPICAV-3-SOIR-V2.0/EXTRAS/20060912_I01/20060912_I01_128_ANIM.GIF

../VEX-Y_V-SPICAV-3-SOIR-V2.0/EXTRAS/20060912_I01/20060912_I01_128_ANIM.LBL

../VEX-Y_V-SPICAV-3-SOIR-V2.0/EXTRAS/20060912_I01/20060912_I01_129_ANIM.GIF

../VEX-Y_V-SPICAV-3-SOIR-V2.0/EXTRAS/20060912_I01/20060912_I01_129_ANIM.LBL

2.4.7. Derived and other Data Products

Delivery of any other derived data or data products resulting from cooperation with other instrument teams is not foreseen.

2.4.8. Ancillary Data Usage

SPICE files produced by PST/ESTEC in collaboration with NAIF/JPL from the VENUS Express orbit files generated by ESOC will be used in our data processing chain, in particular to generate geometry and attitude files. SPICE files are available from the following file servers:

At ESTEC FTP Server ftp://gorilla.estec.esa.int/pub/projects/VenusExpress/data/spice/

At NAIF FTP Server: ftp://naif.jpl.nasa.gov/pub/naif/VEX

spacecraft clock kernel files

Available SPICE files are:

8. SCLK

| 1. SPK | spacecraft/planet/satellites/asteroids ephemeris data kernel files |
|--------|--|
| 2. EK | event kernel – no EK available for VENUS EXPRESS |
| 3. CK | C-matrix instrument attitude kernel files |
| 4. LSK | leap second kernel files |
| 5. FK | frame kernel files |
| 6. IK | instrument kernel files |
| 7. PCK | planetary constant kernel files |

Orbit numbering files, which are derived data product from the VEX kernel data set, are also available at ESTEC or NAIF FTP Servers (in the ORBNUM directory).



VEX-BIRA-AR-02

issue date: 18/04/13 issue number 007 Page 25 of 58

SPICE subroutines are also available at ftp://naif.jpl.nasa.gov/pub/naif/toolkit/ to help the use of these kernels and tutorials and documentation can be retrieved from http://naif.jpl.nasa.gov/naif/tutorials.html and http://naif.jpl.nasa.gov/naif/documentation.html.

2.4.9. Geo index files

One geometry index .TAB-file with its associated .LBL-file is generated for the whole data set:

- ../VEX-Y_V-SPICAV-3-SOIR-V2.0/INDEX/GEO_VENUS.LBL
- ../VEX-Y_V-SPICAV-3-SOIR-V2.0/INDEX/GEO_VENUS.TAB

The .TAB-file is a list of consecutive footprints, one footprint for every observation in the data set. Each footprint consists of a number of lines in the table, each line corresponding to a measurement, i.e. there are as much lines in the footprint as there are seconds in the observation. The footprint however is limited to measurements that have a tangential height of the SOIR boresight between 220 and 40 km (last column in GEO index table). It is possible that for certain measurements (highest or lowest tangential heights) no measurements were taken. In that case N/A values (999.999 or -999.999) are placed in the table for geometric parameters that can not be calculated.

Each line in the GEO index table contains a number of geometric parameters describing the exact location of each measurement. The geometric parameters are documented in the corresponding DESCRIPTION fields in the .LBL-file.

The 6 parameters describing the footprint are (START_POINT_LATITUDE, START_POINT_LONGITUDE), (CENTER_LATITUDE, CENTER_LONGITUDE), (END_POINT_LATITUDE, END_POINT_LONGITUDE). The CENTER point is the tangential point itself projected on a 60 km altitude shell around Venus. The START point and END point are points at the left and the right of the CENTER point, so that at each measurement (each second) not one point but one line is defined as footprint of the measurement. The complete footprint of the observation is then a sequence of such traces or the contour described by the extremes of the traces (the START and the END points).

START and END point are situated in a tangential plain to the planet, perpendicular to the boresight, at a distance of 10 km (when the tangential height is between 40 and 100 km) and at variable distance (when the tangential height is between 100 and 220 km). This variable distance is calculated by linear regression between the 2 following (tangential height, distance to center)-points: (100 km, 10 km), (250 km, 500 km).



VEX-BIRA-AR-02 issue date: 18/04/13 issue number 007 Page 26 of 58

2.5. Standards

2.5.1. PDS standard

The PDS standard used to describe data products in the SOIR archive is that of PDS version 3.6 [2]. Each PDS archived product is described using label objects that provide information about the data types of stored values.

In order to identify and describe the organization, content, and format of each data product, PDS requires a distinct data product label for each individual data product file. This data product label can be attached or detached from the data. The SOIR PDS data product label is detached from the data and resides in a separate file which contains a pointer to the data product file. There is one detached label file for every data product file. The label file should have the same base name as its associated data file, but the extension is .LBL.

Each PDS label must begin with the PDS_VERSION_ID data element. This element identifies the published version of the standards to which the label adheres. For labels adhering to the standards version 3.6 the appropriate value is "PDS3":

```
PDS VERSION ID = PDS3
```

PDS data product labels contain data element informations that describe important attributes of the physical structure of a data product file. The PDS file characteristic data elements are:

```
RECORD_TYPE, RECORD_BYTES, FILE_RECORDS.
```

The RECORD_TYPE data element identifies the record characteristics of the data product file. The RECORD_BYTES data element identifies the number of bytes in each physical record in the data product file. The FILE_RECORDS data element identifies the number of physical records in the file.

The following data identification elements must be included in product labels for all spacecraft science data products:

```
DATA_SET_ID , PRODUCT_ID , INSTRUMENT_HOST_NAME , INSTRUMENT_NAME , TARGET_NAME , START_TIME , STOP_TIME , SPACECRAFT_CLOCK_START_COUNT , SPACECRAFT_CLOCK_STOP_COUNT , PRODUCT_CREATION_TIME.
```

The PDS requires a separate data object definition within the product label for each object in the product, to describe the structure and associated attributes of each constituent object.

Object definitions are of the form:

```
OBJECT = aaa where aaa is the name of the data object ...

END_OBJECT = aaa
```

The PDS uses a pointer within the product labels to identify the file location for all objects which are described in the label file. For example

```
^SOIR_TABLE = "20060809_M04_C03_120.TAB"
```

2.5.2. Time Standards

The PDS formation rule for dates and time in UTC is:

```
YYYY-MM-DDThh:mm:ss.fff or YYYY-DDDThh:mm:ss.fff
```

With YYYY = year (0000-9999), MM = month (01-12), DD = day of month (01-31), DDD = day of year (001-366), T = date/time separator, hh = hour (00-23), mm = minute (00-59), ss = second (00-59), fff = fractions of second (000-999) (restricted to 3 digits)



VEX-BIRA-AR-02

issue date: 18/04/13 issue number 007 Page 27 of 58

The START_TIME and STOP_TIME data elements required in data product labels and catalog templates use the UTC format. Times in any format other than the ISO/DIS 8601 format described above are considered to be in a format native to the data set, and thus "native times".

The spacecraft clock reading often provides the essential timing information for a space-based observation. Therefore, the elements SPACECRAFT_CLOCK_START_COUNT and SPACECRAFT_CLOCK_STOP_COUNT are required in labels describing space-based data. This value is formatted as a string to preserve precision.

Spacecraft clock counts shall be represented as a right-justified character string field with a maximum length of thirty characters.

The SPACECRAFT_CLOCK_START_COUNT and SPACECRAFT_CLOCK_STOP_COUNT represent the on-board time counters (OBT) of the spacecraft and instrument computers. This OBT counter is given in the headers of the experiment telemetry source packets. It contains the data acquisition start time as 32 bit of unit seconds followed by 16 bit of fractional seconds. The time resolution of the fractional part is $2^{-16} = 1.52 \times 10^{-5}$ seconds. Thus the OBT is represented as a decimal real number in floating-point notation with 5 digits after the decimal point.

A reset of the spacecraft clock is represented by an integer number followed by a slash, e.g. "1/" or "2/".

Examples

```
SPACECRAFT_CLOCK_START_COUNT = "1/21983325.39258"
SPACECRAFT_CLOCK_START_COUNT = "21983325.39258"
SPACECRAFT_CLOCK_START_COUNT = "2/0000325.39008"
```

2.5.3. Reference Systems

The SOIR data products are not projected into any coordinate system, however some basic geometric parameters are provided in the data files (described in the associated detached labels) and in the GEO_VENUS index tables.



issue date: 18/04/13 issue number 007 Page 28 of 58

3. Archive Format and Content

This section describes the format of SOIR Archive Volumes. Data in the archive will be formatted in accordance with Planetary Data System specifications [2].

3.1. Format and Conventions

3.1.1. Deliveries and Archive Volume Format

3.1.1.1. SPICAV Deliveries

At the end of the priority phase the data will be delivered to PSA at ESTEC. BIRA-IASB is the single point of contact for the PSA archive team and for data distribution (during priority phase).

Deliveries to the PSA will be made by the SOIR archive team. Target date for delivery of SOIR data (both PSA level 1b and 2) to PSA is 4 months after the end of a specific VEX mission phase.

3.1.1.2. Archive Volume Format and Concept of Deliveries

The SOIR_ARCHIVE volume set contains 3 archive volumes, each corresponding to a specific data level (Figure 8)

- VEXSPI 1003 1B SOIR data level 0.1b = PSA data level 1b
- VEXSPI 2003 2 SOIR data level 1.0 = PSA data level 2
- VEXSPI_3003_3 SOIR data level 2.0 = PSA data level 3 (TBD)



issue date: 18/04/13 issue number 007 Page 29 of 58

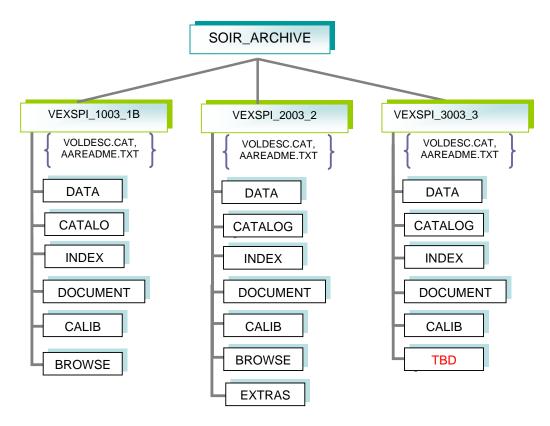


Figure 8 SOIR archive directory structure

Each SPICAV archive volume has the name of the VOLUME_ID.

In each archive volume, the following standard directories are included:

| • | DATA | contains one or more subdirectories of data products with data files (.TAB) and detached |
|---|------|--|
| | | label files (.LBL) |

CATALOG PDS catalogue files

INDEX indices to assist in locating data of interest + GEO_VENUS index (footprints)

documentation, supplementary and ancillary information to assist in understanding and **DOCUMENT**

using the data products. + calibration software

CALIB calibration files to process the data

SOFTWARE not used GEOMETRY: not used

BROWSE At PSA level 1B intensity plot.

At PSA level 2 1 intensity plot, P order overview plots,



VEX-BIRA-AR-02 issue date: 18/04/13 issue number 007 Page 30 of 58

• EXTRAS (only at level2)

P order animations (P = number of orders measured during a certain observation)

In the ROOT directory of each archive volume, 2 files give an overview of the archive volume in ASCII format (AAREADME.TXT file) and a description of the volume in PDS format (VOLDESC.CAT file).

Within the Planetary Science Archive (PSA) the archive volume represents an online delivery. Deliveries are based on the concept of a release and a revision of a well-defined period of time. This concept [4] allows the delivery of experiment data without the delivery of all supplementary information, that has already been delivered at the first initial delivery of a fully PDS compatible archive volume, containing the VOLDESC.CAT file and all necessary CATALOG, DOCUMENT, INDEX, DATA,... directories and their content. The usage of the release object is not fully compliant with the PDS standard 3.6, however the full data set itself is PDS compatible. This concept should be transparent to the end user.

3.1.1.3. VOLDESC.CAT file

The VOLDESC.CAT file gives a description of the archive volume in a PDS format.

Example PSA level 2 SOIR data volume, release 0001, revision 0000

```
PDS VERSION ID
                                = PDS3
RELEASE ID
                                = 0001
                                = 0000
REVISION ID
OBJECT
                                = VOLUME
  DATA_SET_ID
                                = "VEX-Y/V-SPICAV-3-SOIR-V1.0"
                                = "This volume contains the PSA level 2 SOIR data"
  DESCRIPTION
                                = "ONLINE"
  MEDIUM_TYPE
  PUBLICATION_DATE
                                = 2006-10-05
  VOLUME_FORMAT
                                = "ISO-9660"
                                = VEXSPI_2003
  VOLUME_ID
                                = "VOLUME 3: SPICAV SOIR VENUS EXPRESS DATA"
  VOLUME_NAME
                                = "MISSION TO VENUS"
  VOLUME_SERIES_NAME
  VOLUME_SET_NAME
                                = "VENUS EXPRESS SPICAV DATA PRODUCTS"
  VOLUME_SET_ID
                                = BE_BIRA_IASB_VEXSPI_2000
  VOLUME VERSION ID
                                = "VERSION 1"
  VOLUMES
  OBJECT
                                = CATALOG
    ^DATA_SET_CATALOG = "DATASET.C."
^INSTRUMENT_CATALOG = "INST.CAT"
                                = "DATASET.CAT"
    ^INSTRUMENT_HOST_CATALOG = "INSTHOST.CAT"
   ^REFERENCE_CATALOG
                                = "MISSION.CAT"
                                = "REFERENCE.CAT"
    ^DATA_SET_RELEASE_CATALOG
                                = "RELEASE.CAT"
    ^SOFTWARE_CATALOG
                                = "SOFTWARE.CAT"
  END_OBJECT
                                = CATALOG
                                = DATA_PRODUCER
   INSTITUTION_NAME
                                = "BELGIAN INSTITUTE FOR SPACE AERONOMY"
    FACILITY_NAME
                                = "N/A"
                                = "EDDY NEEFS"
   FULL NAME
                                = "RINGLAAN 3 1180 BRUSSELS"
    ADDRESS TEXT
  END OBJECT
                                = DATA_PRODUCER
                                = VOLUME
END OBJECT
```

3.1.1.3.1. **VOLUME_ID**

The VOLUME_ID of a SOIR archive volume is composed by combining the following fields



VEX-BIRA-AR-02 issue date: **18/04/13**

issue number 007 Page 31 of 58

- the mission identifier VEX
- the instrument identifier SPI
- an underscore
- a 4 digit sequence number dedicated to the SOIR data: 1003 (L1B), 2003 (L2), 3003 (L3)

Hence the VOLUME ID for SOIR is VEXSPI 1003 (L1B), VEXSPI 2003 (L2), VEXSPI 3003 (L3).

If a volume is refurbished because of errors in the initial production, the VOLUME_ID remains the same while the VOLUME VERSION ID is incremented.

3.1.1.3.2. **VOLUME_SET_ID**

Each SOIR archive volume is also identified by a VOLUME SET_ID composed by combining the following fields

- the country abbreviation BE
- the government branch BIRA
- the discipline IASB
- the mission identifier VEX
- the instrument identifier SPI
- a 4 digit sequence number

The VOLUME_SET_ID for SOIR is BE_BIRA-IASB_VEXSPI_1000 (L1B), BE_BIRA-IASB_VEXSPI_2000 (L2), BE_BIRA-IASB_VEXSPI_3000 (L3),

3.1.1.3.3. RELEASE_ID and REVISION_ID

A data set release (or volume release) contains data from a well-defined period of time and is identified by a RELEASE_ID keyword. The first release (RELEASE_ID = 0001) is a fully validated, complete PSA data set. A volume release is made of at least one revision the initial revision. The initial revision contains the initial data of a data set release and is identified by a REVISION ID equal to 0000.

All labels within the first release will also contain the keywords

A following revision of the data set release (updated files, supplementary files, deleted files) would need the value of the REVISION_ID incremented by one (eg. RELEASE_ID = 0001, REVISION_ID = 0001).

Labels of the updated files will have the keywords

Any further release covering a following period of time would need the value of the RELEASE_ID incremented by one, with an initial revision (eg. RELEASE_ID = 0002, REVISION_ID = 0000).

The new data labels will contain the keywords

RELEASE_ID =
$$0002$$

REVISION ID = 0000



issue date: 18/04/13 issue number 007 Page 32 of 58

The VOLDESC.CAT file shall contain the keywords RELEASE_ID and REVISION_ID set to the latest RELEASE_ID and within this release to the latest REVISION ID.

3.1.1.3.4. CATALOG object

The VOLDESC.CAT file contains a CATALOG object with pointers to catalog files stored in the CATALOG directory. Files in the CATALOG directory provide a top-level understanding of the mission, spacecraft, instruments, and data sets.

One of these files, the RELEASE.CAT catalog file, contains a release object, which fully defines the releases and revisions of deliveries.

3.1.1.4. The release object

A release object needs to be included in each archive volume to fully describe each release and revision within this release. This object is not PDS-compliant.

Example PSA level 2 SOIR data volume, release 0001, revision 0000

```
PDS_VERSION_ID = PDS3
LABEL_REVISION_NOTE = "E.NEEFS, 2006-10-06 (original)"
RECORD_TYPE = STREAM
RELEASE_ID = 0001
REVISION_ID = 0000
OBJECT = DATA SET RELEASE
DATA_SET_ID = "VEX-Y/V-SPICAV-3-SOIR-V1.0"
RELEASE_ID = 0001
DESCRIPTION = "
 This release contains the PSA level 2 data of the SOIR instrument on
 board of spacecraft Venus Express.
 These data underwent a number of correction and calibration procedures.
This release contains data measured between May 12th 2006 (orbit 21)
 and August 31st 2006 (orbit 132).
 Revision 0000 contains the original delivery. "
 OBJECT = REVISION
REVISION_ID = 0000
 REVISION_DATE = 2006-10-06
 REVISION_MEDIA = "ONLINE"
 DESCRIPTION = "FIRST DELIVERY: RELEASE 0001, REVISION: 0000"
 END OBJECT = REVISION
END_OBJECT = DATA_SET_RELEASE
```

A release will concern a well-defined period of time, based on the nominal science mission timeline, as shown in the SOIR archive volume delivery schedule (section 0). Each release will be described in this file by a DATA_SET_RELEASE object, containing all keyword-value pairs that are necessary to identify the release (DATA_SET_ID, RELEASE_ID, DESCRIPTION, ...). The DESCRIPTION part of the DATA_SET_RELEASE object will contain the full history of the release including all previous revisions. Each revision of a release is added in the release catalog object and all necessary information about this revision is given by a REVISION object.

A revision of this release might be added after improvement of the data.

Example PSA level 2 SOIR data volume, release 0001, revision 0001

```
PDS_VERSION_ID = PDS3
LABEL_REVISION_NOTE = "E.NEEFS, 2006-10-07 (original)"
RECORD_TYPE = STREAM
RELEASE_ID = 0001
REVISION_ID = 0000
```



issue date: 18/04/13 issue number 007 Page 33 of 58

```
OBJECT = DATA_SET_RELEASE
DATA_SET_ID = "VEX-Y/V-SPICAV-3-SOIR-V1.0"
 RELEASE ID = 0001
 DESCRIPTION = "
 This release contains the PSA level 2 data of the SOIR instrument on
 board of spacecraft Venus Express.
 These data underwent a number of correction and calibration procedures.
 This release contains data measured between May 12th 2006 (orbit 21)
 and August 31st 2006 (orbit 132).
 Revision 0000 contains the original delivery. "
 OBJECT = REVISION
REVISION_ID = 0000
 REVISION_DATE = 2006-10-06
 REVISION MEDIA = "ONLINE"
 DESCRIPTION = "FIRST DELIVERY: RELEASE 0001, REVISION: 0000"
 END OBJECT = REVISION
 OBJECT = REVISION
 REVISION_ID = 0001
 REVISION_DATE = 2006-10-07
 REVISION_MEDIA = "ONLINE"
 DESCRIPTION = "RELEASE 0001, REVISION: 00001,
                                    Modification of the label files"
 END_OBJECT = REVISION
END OBJECT = DATA SET RELEASE
END
```

A following release of a new well defined period of time in the archive volume will be described by a new DATA_SET_RELEASE object in the same RELEASE.CAT file.

Example PSA level 2 SOIR data volume, release 0002, revision 0000

```
PDS_VERSION_ID = PDS3
LABEL_REVISION_NOTE = "E.NEEFS, 2006-10-08 (original)"
RECORD_TYPE = STREAM
RELEASE_ID = 0002
REVISION_ID = 0000
OBJECT = DATA SET RELEASE
DATA_SET_ID = "VEX-Y/V-SPICAV-3-SOIR-V1.0"
RELEASE_ID = 0002
 DESCRIPTION = "
 This release contains the PSA level 2 data of the SOIR instrument on
 board of spacecraft Venus Express.
 These data underwent a number of correction and calibration procedures.
 This release contains data measured between September 1st 2006 (orbit 133)
 and November 30th 2006 (orbit 223).
 Revision 0000 contains the original delivery. "
 OBJECT = REVISION
 REVISION_ID = 0000
 REVISION DATE = 2006-10-08
 REVISION_MEDIA = "ONLINE"
 DESCRIPTION = "SECOND DELIVERY: RELEASE 0002, REVISION: 0000"
 END OBJECT = REVISION
END_OBJECT = DATA_SET_RELEASE
OBJECT = DATA_SET_RELEASE
 DATA_SET_ID = "VEX-Y/V-SPI-1-SOIRSPECTRA-V1.0"
 RELEASE_ID = 0001
 DESCRIPTION = "
```



VEX-BIRA-AR-02 issue date: 18/04/13 issue number 007

Page 34 of 58

```
This release contains the PSA level 2 data of the SOIR instrument on
 board of spacecraft Venus Express.
 These data underwent a number of correction and calibration procedures.
 This release contains data measured between May 12th 2006 (orbit 21)
 and August 31st 2006 (orbit 132).
 Revision 0000 contains the original delivery. "
 OBJECT = REVISION
 REVISION_ID = 0000
 REVISION_DATE = 2006-10-06
 REVISION_MEDIA = "ONLINE"
 DESCRIPTION = "FIRST DELIVERY: RELEASE 0001, REVISION: 0000"
 END_OBJECT = REVISION
 OBJECT = REVISION
 REVISION_ID = 0000
 REVISION_DATE = 2006-10-07
REVISION_MEDIA = "ONLINE"
DESCRIPTION = "RELEASE 0001, REVISION: 00001,
       Modification of the label files"
 END OBJECT = REVISION
END_OBJECT = DATA_SET_RELEASE
END
```

3.1.1.5. *Index files*

The PDS standard defines index files containing information that allows a user to locate data of interest. The index table files below the INDEX directory cover all data set releases and revisions. Therefore the index table files will contain at least two columns named RELEASE ID and REVISION ID.

The index label files describing the index table files shall contain the keywords RELEASE_ID and REVISION_ID, set to the latest RELEASE_ID and within this release to the latest REVISION_ID (same as the VOLDESC.CAT file).

The INDEX directory will contain 3 types of index files

INDEX.TAB : the index into the DATA directory

BROWSE.TAB : the index into the BROWSE directory

GEO_VENUS.TAB : the footprints of all the observations in the data set

To each .TAB file is associated a detached .LBL label file.

3.1.2. Data Set Name and Data Set ID Formation

Each PDS data set must have a unique name (DATA_SET_NAME) and a unique identifier (DATA_SET_ID). The name and identifier should be composed based on the following elements

Instrument host name : VENUS EXPRESSTarget : e.g. VENUS/SKY

• Instrument host ID : VEX

• Target ID : e.g. V (VENUS), Y (SKY/CRUISE)

Instrument ID : SPICAV
 Data processing level number : see below

Mission phase abbreviation (optional) : see below



VEX-BIRA-AR-02 issue date: 18/04/13 issue number 007 Page 35 of 58

Description (optional) : see belowVersion number : e.g. V1.0

Within the DATA_SET_NAME, elements are separated by blanks. Within the DATA_SET_ID, elements are separated by hyphens. Multiple instrument hosts, instruments or targets are referenced in the DATA_SET_NAME or DATA_SET_ID by concatenation of the values with a forward slash, "/", which is interpreted as "and."

Data processing level number

The data processing level number is the National Research Council (NRC) Committee on Data Management and Computation (CODMAC) data processing level number

| Level | Type | Data Processing Level Description | | | | |
|-------|------------------|--|--|--|--|--|
| 1 | Raw Data | Telemetry data with data embedded | | | | |
| 2 | Edited Data | Corrected for telemetry errors and split or de-commutated into a data set for a given instrument. Sometimes called Experimental Data Record (EDR). | | | | |
| 3 | Calibrated Data | Edited data that are still in units produced by instrument, but that have been corrected so that values are expressed in or are proportional to some physical unit such as radiance. No resampling, so edited data can be reconstructed. | | | | |
| 4 | Resampled Data | Data that have been resampled in the time or space domains in such a way that the original edited data cannot reconstructed. Could be calibrated in addition to being resampled. | | | | |
| 5 | Derived Data | Derived results, as maps, reports, graphics, etc. | | | | |
| 6 | Ancillary Data | Nonscience data needed to generate calibrated or resampled data sets. Consists of instrument gains, offsets, pointing information for scan platforms, etc. | | | | |
| 7 | Correlative Data | Other science data needed to interpret space-based data sets. | | | | |
| 8 | User Description | Description of why the data were required, any peculiarities associated with the data sets, and enough documentation to allow secondary user to extract information from the data. | | | | |

Mission phase abreviation (optional)

Data set type is the concatenation of the data type and of the PRODUCT_TYPE keyword (e.g. EDR, RDR) provided in each PDS data product labels.

Description (optional)

The CODMAC level for some of the datasets is the same, and this means the end user has no way of knowing which dataset he is looking at from the data processing level number alone. Therefore, in order to help the end user, the STANDARD_DATA_PRODUCT_ID keyword has been added to all of SPICAV data product labels and the value of this keyword is given in the Description component of the DATA_SET_ID. The value must be no more that 4 characters long. The STANDARD_DATA_PRODUCT_ID for SOIR is "SOIR"

For the different SOIR levels the corresponding CODMAC level and PRODUCT TYPE are given in Figure 9

| SOIR LEVEL | CONTENTS | PSA LEVEL | CODMAC | PRODUCT TYPE |
|------------|-----------------|-----------|--------|------------------------------|
| 0.1B | raw data | 1B | 2 | EDR – Experiment Data Record |
| 1.0 | calibrated data | 2 | 3 | RDR – Reduced Data Record |
| 2.0 | science data | 3 | 5 | DDR – Derived Data Record |

Figure 9 Correspondence between SOIR, PSA and CODMAC levels



VEX-BIRA-AR-02

issue date: 18/04/13 issue number 007 Page 36 of 58

For a data set containing the first version of SOIR data collected from the SPICAV instrument on Venus Express during the cruise and Venus nominal phases

The DATA SET NAME for SOIR would be

- VENUS EXPRESS SKY/VENUS SPICAV 2 SOIR V1.0 for PSA level 1B data
- VENUS EXPRESS SKY/VENUS SPICAV 3 SOIR V1.0 for PSA level 2 data

The DATA SET ID for SOIR would be

- VEX-Y/V-SPICAV-2-SOIR-V1.0 for PSA level 1B data
- VEX-Y/V-SPICAV-3-SOIR-V1.0 for PSA level 2 data

3.1.3. Data Directory Naming Convention

In the DATA directory, data are stored in subdirectories

For PSA level 1B

Subdirectories correspond to observation periods during cruise phase (e.g. pointing test) or medium term planning observation phases (MTP).

```
../VEX-Y_V-SPICAV-2-SOIR-V2.0/DATA/YYYYMMDD_TCC/(files)
```

with YYYY=year, MM=month, DD=day, hh=hours, mm=minutes, ss=seconds, T=measurement type, CC= chronological measurement number of the day (starting at 1).

T (measurement type) can have the following values:

- * I = Ingress (occultation)
- * E = Egress (occultation)
- * M = Miniscan
- * F = Fullscan (outside atmosphere)
- * A = Fullscan (inside atmosphere)
- * N = Nadir
- * C = Pointing calibration

For PSA level 2

Subdirectories correspond to individual observations, i.e. one subdirectory per observation day in orbit around Venus.

```
../VEX-Y_V-SPICAV-3-SOIR-V2.0/DATA/YYYYMMDD_TCC/(files)
```

with YYYY=year, MM=month, DD=day, hh=hours, mm=minutes, ss=seconds, T=measurement type, CC= chronological measurement number of the day (starting at 1).

3.1.4. Filenaming Convention

For PSA level 1B

Data product files provided at PSA level 1B are



VEX-BIRA-AR-02

issue date: 18/04/13 issue number 007 Page 37 of 58

- ../YYYYMMDD_TCC_OBS.TAB (science data)
- ../YYYYMMDD_TCC_TC2.TAB (telecommand type 2)

For PSA level 2

Data product files provided at PSA level 2 are

- ../YYYYMMDD_TCC_xxx.TAB (science data)
- ../YYYYMMDD_TCC_Rxxx.TAB (regression coefficients of full sun spectrum)

with YYYY=year, MM=month, DD=day, hh=hours, mm=minutes, ss=seconds, T=measurement type, CC= chronological measurement number of the day (starting at 1), xxx=order number.

Associated detached label files follow the same filenaming convention with the .LBL extension.



VEX-BIRA-AR-02

issue date: 18/04/13 issue number 007 Page 38 of 58

APPENDIX 1: Content of directories

Archive Directory

- ../VEXSPI_1003_1B
- ../VEXSPI_2003_2
- ../VEXSPI_3003_3

Root Directory

- ../CATALOG
- ../CALIB
- ../DATA
- ../DOCUMENT
- ../INDEX
- ../BROWSE
- ../EXTRAS

AAREADME.TXT VOLDESC.CAT (only on PSA level 2)

Catalog Directory

CATINFO.TXT DATASET.CAT INST.CAT INSTHOST.CAT MISSION.CAT MISSION.CAT SOFTWARE.CAT RELEASE.CAT

Index Directory

INDXINFO.TXT INDEX.TAB INDEX.LBL BROWSE.TAB BROWSE.LBL GEO_VENUS.TAB GEO_VENUS.LBL



issue date: 18/04/13 issue number 007 Page 39 of 58

Data Directory

For PSA level 2

```
/20051125_C01
/20051127_C01
/20051128_C01
/20051129_C01
/20051214_C01
/20051214_C02
/20051214_C03
/20051214_C04
/20060116_C01
/20060117_C01
/20060118_C01
/20060221_CO1
/20060509_C01
/20060510_C01
/20060512_I01
/20060526_I01
/20060527_I01
/20060530_I01
/20060805_A01
/20060805_A02
/20060807_I01
                           /20060809_I01_OBS.LBL
/20060809_I01_OBS.TAB
/20060809_I01
                           /20060809_I01_TC2.LBL
                           /20060809_I01_TC2.TAB
/20060810_E01
/20060812_I01
```

For PSA level 3

```
/20060512_I01
/20060526_I01
/20060527_I01
/20060530_I01
/20060807_I01
/20060809_I01
                            /20060809_I01_120.LBL
                            /20060809_I01_120.TAB
                            /20060809_I01_121.LBL
                            /20060809_I01_121.TAB
                            /20060809_I01_122.LBL
                            /20060809_I01_122.TAB
/20060809_I01_123.LBL
                            /20060809_I01_123.TAB
/20060810_E01
/20060812_I01
/20060813_E01
/20060815_I01
/20060817_E01
/20060820_E01
/20060823_E01
/20060829_E01
```

Browse Directory

For PSA level 2

```
/20051125_C01
/20051127_C01
/20051128_C01
```



VEX-BIRA-AR-02

issue date: 18/04/13 issue number 007 Page 40 of 58

```
/20051129 C01
/20051214_C01
/20051214 C02
/20051214_C03
/20051214 C04
/20060116_C01
/20060117_C01
/20060118_C01
/20060221_CO1
/20060509_C01
/20060510_C01
/20060512_I01
/20060526_I01
/20060527_I01
/20060530_I01
/20060805_A01
/20060805_A02
/20060807_I01
                           /20060809_I01_INT.JPG
/20060809_I01_INT.LBL
/20060809_I01
/20060810_E01
/20060812_I01
For PSA level 3
/20060512_I01
/20060526_I01
/20060527_I01
/20060530_I01
/20060807_I01
                           /20060809_I01_120.LBL
/20060809_I01
                           /20060809_I01_120.JPG
                           /20060809_I01_121.LBL
                           /20060809_I01_121.JPG
                           /20060809_I01_122.LBL
                           /20060809_I01_122.JPG
                           /20060809_I01_123.LBL
                           /20060809_I01_123.JPG
                           /20060809_I01_INT.JPG
                           /20060809_I01_INT.LBL
/20060810_E01
/20060812_I01
/20060813_E01
/20060815_I01
/20060817_E01
/20060820_E01
/20060823_E01
/20060829_E01
```

Extras Directory

Only for PSA level 2

```
/20060512_I01
/20060526_I01
/20060527_I01
/20060530_I01
/20060807_I01
/20060809_I01 /20060809_I01_120_ANIM.LBL
/20060809_I01_121_ANIM.LBL
/20060809_I01_121_ANIM.LBL
/20060809_I01_121_ANIM.GIF
/20060809_I01_122_ANIM.LBL
/20060809_I01_122_ANIM.LBL
/20060809_I01_123_ANIM.LBL
/20060809_I01_123_ANIM.LBL
/20060809_I01_123_ANIM.GIF
```



VEX-BIRA-AR-02

issue date: 18/04/13 issue number 007 Page 41 of 58

```
/20060812_I01
/20060813_E01
/20060815_I01
/20060817_E01
/20060820_E01
/20060823_E01
/20060829_E01
```

Geometry Directory

Not used for SOIR

Software Directory

Not used for SOIR

Calibration Directory

```
AOTF_F_WN.LBL
AOTF_F_WN.TAB
AOTF_TF_BINNING03.LBL
AOTF_TF_BINNING03.TAB
AOTF_TF_BINNING04.LBL
AOTF_TF_BINNING04.TAB
AOTF_TF_BINNING12.LBL
AOTF_TF_BINNING12.TAB
AOTF_TF_BINNING16.LBL
AOTF_TF_BINNING16.TAB
BLAZE.LBL
BLAZE.TAB
RESOL_BINNING03.LBL
RESOL_BINNING03.TAB
RESOL_BINNING04.LBL
RESOL_BINNING04.TAB
RESOL_BINNING12.LBL
RESOL_BINNING12.TAB
RESOL_BINNING16.LBL
RESOL_BINNING16.TAB
```

Label Directory

There is no label directory. All PDS detached label files describing data or document files in a volume are in the corresponding data directory.

Document Directory

```
DOCINFO.TXT
EAICD.DOC
EAICD.TXT
EAICD.PDF
EAICD.LBL
FLIGHT_USER_MANUAL.TXT
FLIGHT_USER_MANUAL.LBL
INSTRUMENT_CALIBRATION_PAPER.DOC
INSTRUMENT_CALIBRATION_PAPER.LBL
TMTC.DOC
```



VEX-BIRA-AR-02

issue date: 18/04/13 issue number 007 Page 42 of 58

TMTC.LBL INSTRUMENT_PAPER.DOC INSTRUMENT_PAPER.LBL ${\tt INSTRUMENT_DESC.TXT}$ ${\tt INSTRUMENT_DESC.LBL}$ INSTRUMENT_MODE_DESC.LBL INSTRUMENT_MODE_DESC.TXT OBSERVATION_TYPE_DESC.LBL OBSERVATION_TYPE_DESC.TXT SOIR_DATAFILE_DESC.LBL SOIR_DATAFILE_DESC.TXT SOIR_CALIBRATION_DESC.LBL SOIR_CALIBRATION_DESC.DOC VEX_ORIENTATION_DESC.LBL VEX_ORIENTATION_DESC.TXT VEX_POINTING_MODE_DESC.LBL VEX_POINTING_MODE_DESC.TXT VEX_SCIENCE_CASE_ID_DESC.LBL VEX_SCIENCE_CASE_ID_DESC.TXT SOIR_DATA_QUALITY_DESC.EBL SOIR_DATA_QUALITY_DESC.TXT SOIR_CALIBRATION_SOFTWARE.LBL SOIR_CALIBRATION_SOFTWARE.TXT VEX_ORIENTATION_DESC.TXT VEX_ORIENTATION_DESC.LBL VEX_POINTING_MODE_DESC.TXT VEX_POINTING_MODE_DESC.LBL VEX_SCIENCE_CASE_ID_DESC.TXT VEX_ SCIENCE_CASE_ID_DESC.LBL



issue date: 18/04/13 issue number 007 Page 43 of 58

APPENDIX 2: Data Product Design

This appendix contains example labels for each of the SOIR data product, both for PSA level 1B and level 2.

Data product design - PSA level 1B

Data file

A SOIR data product file at PSA level 1B contains the data of one observation, i.e. the data gathered between a switch ON and a switch OFF of the instrument. This can be an occultation (standard case) but also a calibration or other technological measurement. It covers both the precooling and the effective observation phase.

Each file is an ASCII table, containing 11 thematic columns C and 2581 basic columns c and a variable number of rows, equal to the number of seconds in the observation (precooling + effective observation). For a 10 minutes precooling + a 15 minutes observation period there will be 1500 seconds, hence 1500 rows in the file. Each row contains 28462 bytes. Hence, for a 1500 seconds observation the file size will be approximately 43 Mbytes (42.693.000 bytes)

| | C_1 | | | C_2 | | | C ₉ | | C ₁₀ | | | |
|----------------|-------|----------------|-------|---------|------------------|-------------------|------------------|-------------------|-------------------|-------|-------------------|--|
| | time | | | bin_0 | | | bin ₇ | | housekeeping | | | |
| T_1 | | T_4 | I_1 | • • • | I ₃₂₀ | I_1 | • • • | I_{320} | H_1 | • • • | H_{16} | |
| \mathbf{c}_1 | | C ₄ | c_6 | | C ₃₂₅ | C ₂₂₄₆ | | C ₂₅₆₅ | C ₂₅₆₆ | | C ₂₅₈₁ | |

 C_i (i=1 to 11) are 11 columns

• $C_1 = c_1 \dots c_4$: 4 x 23 bytes, type *character*

• C_2 to $C_9 = c_6 \dots c_{2565}$: 8 x 320 x 10 bytes, type ASCII_integer

• $C_{10} = c_{2566} \dots c_{2581}$: 16 x 11 bytes, type *ASCII_real*

The data table (OBJECT=SOIR_TABLE) is composed of a set of 11 COLUMN objects (TIME, PHASE, BIN_0, BIN_1, BIN_2, BIN_3, BIN_4, BIN_5, BIN_6, BIN_7, HOUSEKEEPING). Each column consists of a certain number of ITEMS (sub-columns of the main column). The sub-columns are separated by comma's and each line is terminated by a carriage return> combination. The object SOIR_TABLE is described in a detached label in the following way

```
OBJECT = SOIR_TABLE
 COLUMNS = 2581
 INTERCHANGE_FORMAT = ASCII
ROW BYTES = 28462
ROWS = 1191
/* column contents : time of measurement */
OBJECT = COLUMN
NAME = TIME
BYTES = 103
DATA_TYPE = CHARACTER
START_BYTE = 2
 ITEMS = 4
 ITEM_OFFSET = 26
 ITEM BYTES = 23
{\tt END\_OBJECT} = {\tt COLUMN}
/* column contents : precooling or observation phase */
```



issue date: 18/04/13 issue number 007 Page 44 of 58

```
/* column contents : first bin of the observation - nr of rows in bin depends on
              configuration in telecommand */
OBJECT = COLUMN
NAME = BIN 1
BYTES = 3519
DATA_TYPE = ASCII_INTEGER
START_BYTE = 110
UNIT = "N/A"
ITEMS = 320
 ITEM_OFFSET = 11
ITEM_BYTES = 10
END_OBJECT = COLUMN
/\star column contents : second bin of the observation - nr of rows in bin depends on
             configuration in telecommand */
OBJECT = COLUMN
NAME = BIN_2
BYTES = 3519
DATA_TYPE = ASCII_INTEGER
START_BYTE = 3630
UNIT = "N/A"
ITEMS = 320
ITEM_OFFSET = 11
 ITEM_BYTES = 10
 END_OBJECT = COLUMN
/* column contents : third bin of the observation - nr of rows in bin depends on
             configuration in telecommand */
OBJECT = COLUMN
NAME = BIN_3
BYTES = 3519
DATA_TYPE = ASCII_INTEGER
START_BYTE = 7150
UNIT = "N/A"
ITEMS = 320
ITEM_OFFSET = 11
 ITEM_BYTES = 10
END_OBJECT = COLUMN
/* column contents : fourth bin of the observation - nr of rows in bin depends on
             configuration in telecommand */
OBJECT = COLUMN
NAME = BIN_4
BYTES = 3519
DATA_TYPE = ASCII_INTEGER
START_BYTE = 10670
UNIT = "N/A"
ITEMS = 320
ITEM_OFFSET = 11
ITEM BYTES = 10
END_OBJECT = COLUMN
/* column contents : fifth bin of the observation - nr of rows in bin depends on
              configuration in telecommand */
OBJECT = COLUMN
NAME = BIN_5
BYTES = 35\overline{19}
DATA_TYPE = ASCII_INTEGER
START_BYTE = 14190
UNIT = "N/A"
ITEMS = 320
ITEM_OFFSET = 11
 ITEM_BYTES = 10
END OBJECT = COLUMN
/* column contents : sixth bin of the observation - nr of rows in bin depends on
              configuration in telecommand */
```



VEX-BIRA-AR-02 issue date: 18/04/13 issue number 007

Page 45 of 58

OBJECT = COLUMN NAME = BIN_6 BYTES = 3519 DATA_TYPE = ASCII_INTEGER START_BYTE = 17710 UNIT = "N/A" ITEMS = 320 ITEM_OFFSET = 11 ITEM_BYTES = 10 END_OBJECT = COLUMN /* column contents : seventh bin of the observation - nr of rows in bin depends on configuration in telecommand */ OBJECT = COLUMN $NAME = BIN_7$ BYTES = 3519 DATA_TYPE = ASCII_INTEGER START_BYTE = 21230 UNIT = "N/A" ITEMS = 320ITEM_OFFSET = 11 ITEM_BYTES = 10 END_OBJECT = COLUMN /* column contents : eighth bin of the observation - nr of rows in bin depends on configuration in telecommand */ OBJECT = COLUMN NAME = BIN_8 BYTES = $35\overline{19}$ DATA_TYPE = ASCII_INTEGER START_BYTE = 24750 UNIT = "N/A" ITEMS = 320 ITEM_OFFSET = 11 ITEM BYTES = 10 END_OBJECT = COLUMN /* following 16 columns are housekeeping values */ $/\!$ FPAT 2 : temperature measurement on focal plane array in detector $^*/$ OBJECT = COLUMN NAME = "FPAT_2" BYTES = 11 DATA_TYPE = ASCII_REAL = 28270 START_BYTE = "N/A" UNIT END_OBJECT = COLUMN /* SOFC : temperature measurement at socket of AOTF */ OBJECT = COLUMN = "SOFC" NAME = 11 BYTES DATA_TYPE = ASCII_REAL START_BYTE = 28282 UNIT = DEGREE END_OBJECT = COLUMN /* BPL_1 : first temperature measurement at baseplate */ OBJECT = COLUMN = "BPL_1" NAME BYTES = 11 DATA_TYPE = ASCII_REAL START_BYTE = 28294 UNIT = DEGREE END_OBJECT = COLUMN

/* BPL_2 : second temperature measurement at baseplate */



issue date: 18/04/13 issue number 007 Page 46 of 58

```
OBJECT
                             = COLUMN
                             = "BPL_2"
NAME
                            = 11
BYTES
DATA_TYPE
                             = ASCII_REAL
START_BYTE
                            = 28306
UNIT
                             = DEGREE
END_OBJECT
                             = COLUMN
/* AOTF_T : temperature measurement inside AOTF box */
OBJECT
                             = COLUMN
NAME
                             = "AOTF_T"
BYTES
                            = 11
DATA_TYPE
                             = ASCII_REAL
START_BYTE
                            = 28318
UNIT
                            = DEGREE
END_OBJECT
                            = COLUMN
/* RF_AMP : amplitude of RF signal that drives AOTF */
                            = COLUMN
OBJECT
                             = "RF_AMP"
NAME
                            = 11
BYTES
                            = ASCII_REAL
DATA_TYPE
START_BYTE
                            = 28330
UNIT
                             = "N/A"
END_OBJECT
                             = COLUMN
/* MOT_C : DAC value used for the control of the cooler motor */
OBJECT
                             = COLUMN
NAME
                             = "MOT_CT"
                            = 11
BYTES
DATA_TYPE
                            = ASCII_REAL
START_BYTE
                            = 28342
                            = "N/A"
UNIT
END_OBJECT
                             = COLUMN
/*\ +12\_{\tt V} : measurement of +12 V power supply */
OBJECT
                             = COLUMN
NAME
                            = "+12_V"
BYTES
                            = 11
DATA_TYPE
                            = ASCII_REAL
START_BYTE
                            = 28354
UNIT
                             = VOLT
 END_OBJECT
                             = COLUMN
/* -12_V : measurement of -12 V power supply */
OBJECT
                             = COLUMN
                             = "-12_V"
NAME
                            = 11
BYTES
                            = ASCII_REAL
DATA TYPE
                            = 28366
START_BYTE
                            = VOLT
UNIT
END_OBJECT
                             = COLUMN
/* +8.5_V : measurement of +8.5 V power supply */
OBJECT
                             = COLUMN
NAME
                             = "+8.5_V"
BYTES
                            = 11
DATA_TYPE
                            = ASCII_REAL
START_BYTE
                             = 28378
                            = VOLT
UNIT
END_OBJECT
                            = COLUMN
/* -8.5_V : measurement of -8.5 V power supply */
OBJECT
                             = COLUMN
                             = "-8.5_V"
NAME
                             = 11
BYTES
```



issue date: 18/04/13 issue number 007 Page 47 of 58

```
= ASCII_REAL
DATA TYPE
{\tt START\_BYTE}
                            = 28390
UNIT
                            = VOLT
                                = COLUMN
END_OBJECT
/*\ +3.3\_V : measurement of +3.3 V power supply */
OBJECT
                            = COLUMN
NAME
                            = "+3.3_V"
BYTES
                            = 11
DATA_TYPE
                            = ASCII_REAL
START_BYTE
                            = 28402
                            = VOLT
UNIT
END_OBJECT
                            = COLUMN
/* +2.5_V : measurement of +2.5 V power supply */
OBJECT
                            = COLUMN
                            = "+2.5_V"
NAME
                            = 11
BYTES
DATA_TYPE
                            = ASCII_REAL
                            = 28414
START_BYTE
                            = VOLT
UNIT
END_OBJECT
                            = COLUMN
/* +5_V : measurement of +5 V power supply */
OBJECT
                            = COLUMN
                            = "+5_V"
NAME
BYTES
                            = 11
DATA_TYPE
                            = ASCII_REAL
START_BYTE
                            = 28426
                            = VOLT
UNIT
END_OBJECT
                            = COLUMN
/* -5_V : measurement of -5 V power supply */
OBJECT
                            = COLUMN
                            = "-5_V"
NAME
                            = 11
BYTES
DATA_TYPE
                            = ASCII_REAL
START_BYTE
                            = 28438
UNIT
                            = VOLT
END_OBJECT
                            = COLUMN
/\star FPAT : temperature measurement on focal plane array in detector used for closed loop
            feedback */
OBJECT
                            = COLUMN
                            = "FPAT"
NAME
BYTES
                            = 11
                           = ASCII_REAL
DATA TYPE
                            = 28450
START_BYTE
                           = KELVIN
UNIT
                            = COLUMN
END_OBJECT
END_OBJECT = SOIR_TABLE
```



VEX-BIRA-AR-02 issue date: 18/04/13

issue number 007 Page 48 of 58

Associated files

At the PSA level 1B each data set contains, besides the main data table file, two associated table files for the telecommands of type 2 issued during this observation. The table for TC2 31 rows. Each row is 19 bytes long, hence a TC2 table file is 589 bytes long.

| C_1 | C_2 | | | | | | |
|----------------------------|-----------------------------|--|--|--|--|--|--|
| telecommand parameter name | telecommand parameter value | | | | | | |

- $C_1 = 1 \times 8$ bytes, type *character*
- $C_2 = 1 \times 8$ bytes, type *ASCII_integer*

The file contains a small table object, namely OBJECT=TC2_TABLE, both consisting of two COLUMN objects (TC_NAMES and TC_VALUES).

```
OBJECT = TC2_TABLE
 INTERCHANGE_FORMAT = ASCII
 ROWS = 31
 ROW_BYTES = 19
COLUMNS = 2
OBJECT = COLUMN
NAME = TC_NAMES
DATA_TYPE = CHARACTER
 START_BYTE = 1
BYTES = 8
END_OBJECT = COLUMN
OBJECT = COLUMN
NAME = TC_VALUES
DATA_TYPE = ASCII_INTEGER
START_BYTE = 10
BYTES = 8
 {\tt END\_OBJECT} = {\tt COLUMN}
END_OBJECT = TC2_TABLE
```

Besides the object definition of the respective tables the label files contain headers that describe a number of supplementary parameters documenting the observation. Below an example.

```
PDS_VERSION_ID = PDS3
/* DESIGN */
/* per observation 1 data file + 1 telecommand file type_1 + 1 telecommand file type_2 */
/*\ 3 label files to accompany the 3 data files */
/* FILE RELATED INFORMATION*/
PRODUCT_ID = "20060828_M05_001_OBS.TAB"
FILE_NAME = "20060828_M05_001_OBS.TAB"
^SOIR_TABLE = "20060828_M05_001_OBS.TAB"
RECORD_TYPE = FIXED_LENGTH
RECORD_BYTES = 33898242
FILE_RECORDS = 1
/* PRODUCER IDENTIFICATION */
PRODUCER_ID = VEX_SPICAV_SOIR
PRODUCER_FULL_NAME = «BERTAUX/NEEFS/MAHIEUX»
PRODUCER_INSTITUTION_NAME = "SERVICE D'AERONOMIE/BELGIAN INSTITUTE FOR SPACE AERONOMY"
PRODUCT CREATION TIME = 2008-04-28T08:45:09
/* DATA DESCRIPTION AND IDENTIFICATION */
DATA_SET_ID = "VEX-Y/V-SPICAV-2-SOIR-V1.0"
```



VEX-BIRA-AR-02 issue date: **18/04/13**

issue date: 18/04/1 issue number 007 Page 49 of 58

```
DATA_SET_NAME = "VENUS EXPRESS SKY/VENUS SPICAV 2 SOIR V1.0"
RELEASE ID = 0001
REVISION_ID = 0000
PRODUCT_TYPE = EDR
PROCESSING_LEVEL_ID = 2
MISSION_NAME = "VENUS EXPRESS"
MISSION_ID = VEX
INSTRUMENT_HOST_NAME = "VENUS EXPRESS"
INSTRUMENT_HOST_ID = VEX
MISSION_PHASE_NAME = "PHASE 0"
INSTRUMENT_NAME = "SPICAV SOLAR OCCULTATION IN THE INFRARED"
INSTRUMENT_ID = SPICAV
INSTRUMENT_TYPE = SPECTROMETER
^INSTRUMENT_DESC = "INSTRUMENT_DESC.TXT"
/* TARGET IDENTIFICATION */
TARGET_TYPE = SUN
TARGET NAME = SUN
RIGHT_ASCENSION = "N/A"
DECLINATION = "N/A"
/* SCIENCE OPERATIONS INFORMATION */
VEX:SCIENCE_CASE_ID = 6
VEX:SCIENCE_CASE_ID_DESC = "See document VEX_SCIENCE_CASE_ID_DESC.TXT in DOCUMENT
       directory"
OBSERVATION_TYPE = AC001A
^OBSERVATION_TYPE_DESC = "OBSERVATION_TYPE_DESC.TXT"
/* TIME RELATED INFORMATION */
START_TIME = 2006-08-28T02:37:33
STOP\_TIME = 2006-08-28T02:57:26
SPACECRAFT_CLOCK_START_COUNT = "1/0047097453.57585"
SPACECRAFT_CLOCK_STOP_COUNT = "1/0047098646.50066"
/* ORBITAL INFORMATION */
ORBIT NUMBER = 129
ORBITAL_ECCENTRICITY = "N/A"
ORBITAL_INCLINATION = "N/A"
ORBITAL_SEMIMAJOR_AXIS = "N/A"
PERIAPSIS_ALTITUDE = "N/A"
PERIAPSIS_ARGUMENT_ANGLE = "N/A"
PERIAPSIS_TIME = "N/A"
SPACECRAFT_ORIENTATION = "N/A"
^SPACECRAFT_ORIENTATION_DESC = "VEX_ORIENTATION_DESC.TXT"
SPACECRAFT_POINTING_MODE = INERT
SPACECRAFT_POINTING_MODE_DESC = "See document VEX_POINTING_MODE_DESC.TXT in DOCUMENT
       directory
/* GEOMETRICAL INFORMATION */
SPACECRAFT_ALTITUDE = "N/A"
SPACECRAFT_SOLAR_DISTANCE = "N/A"
SUB_SPACECRAFT_LATITUDE = "N/A"
SUB_SPACECRAFT_LONGITUDE = "N/A"
SLANT DISTANCE = "N/A"
VEX: OCCULTATION_ENTRY_TIME = 2006-08-28T02:05:50
VEX: OCCULTATION_EXIT_TIME = 2006-08-28T02:52:29
/* QUALITY IDENTIFICATION */
DATA_QUALITY_ID = 0001111
DATA_QUALITY_DESC = "See document SOIR_DATA_QUALITY_DESC.TXT in DOCUMENT directory"
/* INSTRUMENT RELATED INFORMATION */
INSTRUMENT_MODE_ID = HOPPING
^INSTRUMENT_MODE_DESC = "INSTRUMENT_MODE_DESC.TXT"
DETECTOR_ID = SOIR
```

Data product design - PSA level 3

Data file



issue date: 18/04/13 issue number 007 Page 50 of 58

A SOIR data product file at PSA level 3 contains the data of one order throughout a selected reduced part of the observation, containing the scientifically interesting part of the measurement, i.e. the zone around "the occultation", the sunset or sunrise.

Each file is an ASCII table, containing 8 thematic columns C and 680 basic columns c and a variable number of rows, equal to the number of detector binned lined by the number of seconds selected as scientifically interesting occultation data. For a 1 minute occultation period there will be 120 rows in the file if the detector lines are binned in 2 bins. Each row contains 8848 bytes. Hence, for a 60 seconds occultation the file size will be approximately 10.36 Mbytes (1061760 bytes).

| C_1 | C_2 | C ₃ | C ₄ | | C ₅ | | | C ₆ | | | C ₇ | | | C ₈ | | | |
|-------|-------|----------------|------------------|--|-----------------|-------|-----|-------------------|----------------|-----|-----------------------|-------|-----|------------------|-------|--|-----------------|
| time | bin | binning | attitude | | instrumental | | | wavenumber calib. | | | transmittance & noise | | | housekeeping | | | |
| | | | \mathbf{A}_{1} | | A ₁₂ | I_1 | ••• | I_3 | \mathbf{W}_1 | ••• | W_5 | I_1 | ••• | I ₆₄₀ | H_1 | | H ₁₆ |

Table 7: PSA level 2 science data table – TAB-file format

 C_i (i=1 to 8) are sets of 8 columns

 C_1 $= c_1$: 1 x 23 bytes, type *character* C_2 : 1 x 12 bytes, type *ASCII_integer* C_3 $= c_3$: 1 x 12 bytes, type *ASCII_integer* C_4 $= c_4 \dots c_{15}$: 12 x 13 bytes, type ASCII_real C_5 $= c_{16} \ldots c_{18}$: 3 x 12 bytes, type *ASCII_integer* $= c_{19} \dots c_{28}$: 5 x 13 bytes, type ASCII_real : 640 x 13 bytes, type ASCII_real C_7 $= c_{29} \dots c_{668}$ C_8 $= c_{669} \dots c_{684}$: 16 x 13 bytes, type ASCII_real

The data table (OBJECT=SOIR_TABLE) is composed of a set of 7 COLUMN objects (TIME, WAVENUMBER BIN 1, WAVENUMBER BIN 2, TRANSMITTANCE BIN 1, TRANSMITTANCE BIN 2, HOUSEKEEPING, ATTITUDE). Each column consists of a certain number of ITEMS (sub-columns of the main column). The sub-columns are separated by comma's and each line is terminated by a ed> <carriage return> combination. The object SOIR_TABLE is described in a detached label in the following way

```
OBJECT
                                     = SOIR_TABLE
   OBJECT
                                     = COLUMN
        NAME
                                     = "TTME"
                                     = 25
        BYTES
        DATA_TYPE
                                     = CHARACTER
                                     = "N/A"
        UNIT
        ITEMS
                                     = 1
                                     = "Time of measurement"
        DESCRIPTION
    END_OBJECT
                                     = COLUMN
   OBJECT
                                     = COLUMN
                                     = "BIN"
        NAME
        BYTES
        DATA_TYPE
                                     = ASCII_INTEGER
        UNIT
                                     = "N/A"
        ITEMS
        DESCRIPTION
                                     = "Detector bin number"
```



VEX-BIRA-AR-02

issue date: 18/04/13 issue number 007 Page 51 of 58

```
= COLUMN
END OBJECT
OBJECT
                               = COLUMN
   NAME
                               = "BINNING"
   BYTES
                               = 12
   DATA_TYPE
                               = ASCII_INTEGER
   UNIT
                               = "N/A"
   ITEMS
                               = 1
   DESCRIPTION
                               = "Number of detector lines in each bin"
END_OBJECT
                               = COLUMN
OBJECT
                               = COLUMN
                               = "ALT"
   NAME
   BYTES
                               = 13
                               = ASCII_REAL
   DATA_TYPE
   UNIT
                               = "KM"
                               = 1
   ITEMS
                               = "Measurement tangent altitude"
   DESCRIPTION
                               = COLUMN
END_OBJECT
OBJECT
                               = COLIIMN
   NAME
                               = "POINTING_ANGLE"
                               = 13
   BYTES
   DATA_TYPE
                               = ASCII_REAL
   UNIT
                               = "DEGREE"
   ITEMS
                               = 1
   DESCRIPTION
                               = "Measurement complementary pointing angle"
END_OBJECT
                               = COLUMN
OBJECT
                               = COLUMN
   NAME
                               = "DIST2VENUS"
   BYTES
                               = 13
   DATA_TYPE
                               = ASCII_REAL
                               = "KM"
   UNIT
   ITEMS
   DESCRIPTION
                               = "Distance between VEX and Venus"
END_OBJECT
                               = COLUMN
                               = COLUMN
OBJECT
   NAME
                               = "SLIT_TILT_ANGLE"
   BYTES
                               = 13
   DATA_TYPE
                               = ASCII_REAL
   UNIT
                               = "DEGREE"
    ITEMS
   DESCRIPTION
                               = "Slit tilting angle wrt the limbs"
END_OBJECT
                               = COLUMN
OBJECT
                               = COLUMN
   NAME
                               = "SLIT_HEIGHT"
                               = 13
   BYTES
                               = ASCII_REAL
   DATA_TYPE
                               = "KM"
   UNIT
   ITEMS
                               = 1
   DESCRIPTION
                               = "Slit height projection at the tangent point"
END_OBJECT
                               = COLUMN
OBJECT
                               = COLUMN
   NAME
                               = "LATITUDE"
   BYTES
                               = 13
   DATA_TYPE
                               = ASCII_REAL
   UNIT
                               = "DEGREE"
   ITEMS
                               = 1
   DESCRIPTION
                               = "Measurement latitude"
END_OBJECT
                               = COLUMN
OBJECT
                               = COLUMN
                               = "LONGITUDE"
   NAME
   BYTES
                               = 13
                               = ASCII REAL
   DATA_TYPE
                               = "DEGREE"
   UNIT
   ITEMS
                               = 1
                               = "Measurement longitude"
   DESCRIPTION
END OBJECT
                               = COLUMN
```



VEX-BIRA-AR-02 issue date: 18/04/13 issue number 007 Page 52 of 58

```
OBJECT
                               = COLUMN
                               = "LST"
   NAME
   BYTES
                               = 13
                              = ASCII_REAL
   DATA_TYPE
   UNIT
                               = "HOUR"
   ITEMS
                              = 1
   DESCRIPTION
                              = "Measurement local solar time"
END_OBJECT
                               = COLUMN
OBJECT
                               = COLUMN
   NAME
                              = "SPDVEXSUN"
                               = 13
   BYTES
   DATA_TYPE
                               = ASCII_REAL
                               = "KM/S"
   UNIT
   ITEMS
   DESCRIPTION
                              = "Relative speed of VEX wrt Sun in SOIR reference frame projected
                               on disp vector"
END_OBJECT
                               = COLUMN
OBJECT
                               = COLUMN
   NAME
                               = "SPDVENSUN"
                               = 13
   BYTES
   DATA_TYPE
                               = ASCII_REAL
   UNIT
                              = "KM/S"
   ITEMS
                               = 1
   DESCRIPTION
                               = "Relative speed of Venus wrt Sun in SOIR reference frame projected
                               on disp vector"
END_OBJECT
                              = COLUMN
OBJECT
                               = COLUMN
   NAME
                               = "SPDVEXVEN"
                               = 13
   BYTES
   DATA_TYPE
                               = ASCII_REAL
                               = "KM/S"
   UNIT
   ITEMS
                               = 1
                              = "Relative speed of VEX wrt Venus in SOIR reference frame projected
   DESCRIPTION
                               on disp vector"
                              = COLUMN
END_OBJECT
OBJECT
                               = COLUMN
   NAME
                               = "ERROR_ALT"
   BYTES
                               = 13
   DATA_TYPE
                               = ASCII_REAL
   UNIT
                               = "KM"
   ITEMS
                              = 1
   DESCRIPTION
                               = "Error on tangent altitude"
                               = COLUMN
END_OBJECT
OBJECT
                              = COLUMN
                              = "AOTF_F"
   NAME
                               = 12
   BYTES
                               = ASCII_INTEGER
   DATA_TYPE
                              = "KHZ"
   UNIT
                              = 1
   TTEMS
                               = "AOTF frequency"
   DESCRIPTION
END_OBJECT
                               = COLUMN
OBJECT
                               = COLUMN
   NAME
                               = "INTEGRATION_TIME"
    BYTES
                               = 12
   DATA_TYPE
                               = ASCII_INTEGER
   UNIT
                               = "MS"
   ITEMS
                               = 1
   DESCRIPTION
                               = "Detector integration time"
END_OBJECT
                               = COLUMN
OBJECT
                               = COLUMN
                               = "NB_ACC"
   NAME
   BYTES
                               = 12
                               = ASCII_INTEGER
   DATA_TYPE
   UNIT
                               = "N/A"
                               = 1
```

ITEMS



VEX-BIRA-AR-02 issue date: **18/04/13**

issue date: 18/04/13 issue number 007 Page 53 of 58

```
DESCRIPTION
                               = "Number of accumulations on the detector"
                               = COLUMN
END OBJECT
                               = COLUMN
OBJECT
   NAME
                               = "PIXWN"
                               = 65
   BYTES
   DATA_TYPE
                               = ASCII_REAL
   UNIT
                               = "N/A"
   ITEMS
                               = 5
   DESCRIPTION
                               = "Pixel to wavenumber polynomial relation"
END_OBJECT
                               = COLUMN
OBJECT
                               = COLUMN
   NAME
                               = "T"
   BYTES
                               = 4160
   DATA_TYPE
                               = ASCII_REAL
                               = "1"
   UNIT
   ITEMS
                               = 320
   DESCRIPTION
                               = "Transmittance"
END_OBJECT
                               = COLUMN
OBJECT
                               = COLUMN
   NAME
                               = "DT"
   BYTES
                               = 4160
   DATA_TYPE
                               = ASCII_REAL
   UNIT
                               = "1"
    ITEMS
                               = 320
   DESCRIPTION
                               = "Noise"
END_OBJECT
                               = COLUMN
OBJECT
                               = COLUMN
   NAME
                               = "FPAT_2"
                               = 13
   BYTES
   DATA_TYPE
                               = ASCII_REAL
                               = "DEGREE"
   UNIT
   ITEMS
                               = 1
                              = "Temperature measurement on focal plane array in detector"
   DESCRIPTION
                               = COLUMN
END_OBJECT
                               = COLUMN
OBJECT
   NAME
                               = "SOFC'
   BYTES
                               = 13
   DATA_TYPE
                               = ASCII_REAL
   UNIT
                               = "DEGREE"
   ITEMS
                               = 1
                               = "Temperature measurement at socket of AOTF"
   DESCRIPTION
END_OBJECT
                               = COLUMN
OBJECT
                               = COLUMN
                               = "BPL_1
   NAME
   BYTES
                               = 13
                               = ASCII REAL
   DATA_TYPE
                               = "DEGREE"
   UNIT
                               = 1
   ITEMS
                               = "First temperature measurement at baseplate"
   DESCRIPTION
END_OBJECT
                               = COLUMN
OBJECT
                               = COLUMN
   NAME
                               = "BPL_2"
   BYTES
                               = 13
    DATA_TYPE
                               = ASCII_REAL
   UNIT
                               = "DEGREE"
    ITEMS
                               = 1
   DESCRIPTION
                               = "Second temperature measurement at baseplate"
END_OBJECT
                               = COLUMN
OBJECT
                               = COLUMN
                               = "AOTF_T"
   NAME
                               = 13
   BYTES
                               = ASCII_REAL
   DATA_TYPE
                               = "DEGREE"
   UNIT
    TTEMS
                               = 1
   DESCRIPTION
                               = "Temperature measurement inside AOTF box"
```



VEX-BIRA-AR-02 issue date: 18/04/13 issue number 007 Page 54 of 58

```
= COLUMN
END OBJECT
OBJECT
                               = COLUMN
   NAME
                               = "RF_AMP"
   BYTES
                               = 13
                               = ASCII_REAL
   DATA_TYPE
   UNIT
                               = "N/A"
   ITEMS
                               = 1
   DESCRIPTION
                               = "Amplitude of RF signal that drives AOTF"
END_OBJECT
                               = COLUMN
OBJECT
                               = COLUMN
                               = "MOT_CT"
   NAME
   BYTES
                               = 13
                               = ASCII_REAL
   DATA_TYPE
   UNIT
                               = "N/A"
                               = 1
   ITEMS
   DESCRIPTION
                               = "DAC value used for the control of the cooler motor"
                               = COLUMN
END_OBJECT
OBJECT
                               = COLUMN
   NAME
                               = "+12_V'
                               = 13
   BYTES
   DATA_TYPE
                               = ASCII_REAL
   UNIT
                               = "VOLT"
   ITEMS
                               = 1
   DESCRIPTION
                               = "Measurement of +12 V power supply"
END_OBJECT
                               = COLUMN
OBJECT
                               = COLUMN
                               = "-12_V"
   NAME
   BYTES
                               = 13
   DATA_TYPE
                               = ASCII_REAL
                               = "VOLT"
   UNIT
   ITEMS
   DESCRIPTION
                               = "Measurement of -12 V power supply"
END_OBJECT
                               = COLUMN
OBJECT
                               = COLUMN
   NAME
                               = "+8.5_V"
                               = 13
   BYTES
   DATA_TYPE
                               = ASCII_REAL
   UNIT
                               = "VOLT"
    ITEMS
                               = 1
   DESCRIPTION
                               = "Measurement of +8.5 V power supply"
END_OBJECT
                               = COLUMN
OBJECT
                               = COLUMN
                               = "-8.5_V"
   NAME
                               = 13
   BYTES
   DATA_TYPE
                               = ASCII_REAL
                               = "VOLT"
   UNIT
                               = 1
   ITEMS
                               = "Measurement of -8.5 V power supply"
   DESCRIPTION
END_OBJECT
                               = COLUMN
OBJECT
                               = COLUMN
   NAME
                               = "+3.3_{VT}"
                               = 13
   BYTES
   DATA_TYPE
                               = ASCII_REAL
   UNIT
                               = "VOLT"
   ITEMS
                               = 1
   DESCRIPTION
                               = "Measurement of +3.3 V power supply"
END_OBJECT
                               = COLUMN
OBJECT
                               = COLUMN
                               = "+2.5_V"
   NAME
   BYTES
                               = 13
                               = ASCII REAL
   DATA_TYPE
   UNIT
                               = "VOLT"
   ITEMS
                               = 1
                               = "Measurement of +2.5 V power supply"
   DESCRIPTION
                               = COLUMN
END OBJECT
```



VEX-BIRA-AR-02 issue date: 18/04/13

issue number 007 Page 55 of 58

```
OBJECT
                               = COLUMN
                               = "+5_V"
   NAME
                              = 13
   BYTES
                              = ASCII_REAL
   DATA_TYPE
                              = "VOLT"
   UNIT
                              = 1
   ITEMS
   DESCRIPTION
                             = "Measurement of +5 V power supply"
END_OBJECT
                              = COLUMN
OBJECT
                               = COLUMN
   NAME
                              = "-5_V"
   BYTES
                              = 13
   DATA_TYPE
                               = ASCII_REAL
                              = "VOLT"
   UNIT
   ITEMS
                              = "Measurement of -5 V power supply"
   DESCRIPTION
                              = COLUMN
END_OBJECT
OBJECT
                              = COLUMN
                              = "FPAT"
   NAME
   BYTES
                               = 13
                              = ASCII_REAL
= "KELVIN"
   DATA_TYPE
   UNIT
   ITEMS
                              = 1
   DESCRIPTION
                              = "Temperature measurement on focal plane array in detector used for
                                 closed loop feedback"
END_OBJECT
                               = COLUMN
```



VEX-BIRA-AR-02 issue date: 18/04/13 issue number 007 Page 56 of 58

APPENDIX 3: Label keywords descriptions

PDS version information

PDS_VERSION_ID: version number of the PDS standards document that is valid when a data product label is created. For labels

adhering to the PDS Standards Reference, Version 3.6, the appropriate value is [PDS3].

File related information

PRODUCT_ID: unique identifier assigned to a data product. Data file name is used

Example PSA level 1B ["20060812_M04_O05_OBS.TAB"] Example PSA level 2 ["20060809_M04_O03_120.TAB"]

FILE_NAME: name of the data file. E.g. ["20060809_M04_003_OBS.TAB"] for PSA level 1B,

["20060526_M01_001_165.TAB"] for PSA level 2.

SOIR_TABLE: pointer to the table file containing the SPICAV data and described in the label file

Example ["20060809_M04_003_120.TAB"]

RECORD_TYPE: record format of a file. For the SOIR ASCII data files the RECORD TYPE is [FIXED_LENGTH].

RECORD_BYTES: number of bytes in a record = "number of rows in the record" times "row length". For PSA level 1B observation

files the number of rows equals the number of seconds in the observation (order of magnitude 1500), the row length is 28.462 bytes. For PSA level 2 observation files the number of rows equals the number of interesting

observations (seconds) in the occultation (order of magnitude 60), the row length is 10.119 bytes.

FILE_RECORDS: Number of records in a file. Always [1] for SOIR.

Producer identification

PRODUCER_ID: identity of the producer of this dataset [VEX_SPICAV_SOIR]

PRODUCER_FULL_NAME: full name of the person responsible for the production of a data ["BERTAUX/NEEFS"]

 $\textbf{PRODUCER_INSTITUTION_NAME:} institution \ associated \ with \ the \ production \ of \ a \ data \ set \ ["SERVICE D'AERONOMIE/BELGIAN INSTITUTE] \\$

FOR SPACE AERONOMY"]

PRODUCT_CREATION_TIME: time of creation of this data file on the ground (in UTC).

Example for SOIR [2006-10-23T10:06:03]

Data description and identification

DATA_SET_ID: unique alphanumeric identifier of this dataset. For SOIR PSA level 1B ["VEX-Y/V-SPI-2-SOIR-V1.0"]. For SOIR

 $PSA \ \ level \ \ 2 \ \ ["VEX-Y/V-SPI-3-SOIR-V1.0"]. \ \ The \ \ DATA_SET_ID \ \ is \ \ an \ \ abbreviation \ \ of \ \ the$

DATA SET NAME.

DATA_SET_NAME: full name given to a data set or a data product. The data_set_name typically identifies the instrument that acquired

the data, the target of that instrument, and the processing level of the data. For SOIR PSA level 1B "VENUS EXPRESS SKY/VENUS SPICAV 3 SOIR V1.0"]. For SOIR PSA level 1B ["VENUS EXPRESS

SKY/VENUS SPICAV 3 SOIR V1.0"]

RELEASE_ID: number of the release of this data set. E.g. 0001

REVISION_ID: number of the revision of this data set. E.g. 0000

PRODUCT_TYPE: type or category of a data product within a data set [EDR for PSA level 1B, RDR for PSA level 2]

PROCESSING_LEVEL_ID: CODMAC level [2 for PSA level 1B, 3 for PSA level 2]

MISSION_NAME: Name of the mission including the SPICAV instrument ["VENUS EXPRESS"]



VEX-BIRA-AR-02 issue date: 18/04/13 issue number 007 Page 57 of 58

MISSION_ID: [VEX]

INSTRUMENT_HOST_NAME: name of the host spacecraft for the SPICAV instrument ["VENUS EXPRESS"]

INSTRUMENT_HOST_ID: abbreviated name of the host spacecraft [VEX]

MISSION_PHASE_NAME: mission subphases during which the data were collected ["CRUISE", "VOI", "PHASE 0", "PHASE 1", ...]

INSTRUMENT_NAME: name of the instrument ["SPICAV SOLAR OCCULTATION IN THE INFRARED"]

INSTRUMENT_ID: acronym which identifies the instrument [SPICAV-SOIR]

INSTRUMENT_TYPE: type of the instrument [SPECTROMETER]

INSTRUMENT_DESCRIPTOR: pointer to the instrument description text file ["INSTRUMENT_DESC.TXT"]

Target identification

TARGET_TYPE: observed target [SUN]

TARGET_NAME: the name of the target observed in the data [SUN]

RIGHT_ASCENSION: not used for SOIR

DECLINATION: not used for SOIR

Science operations information

VEX: SCIENCE_CASE_ID: case number as used during operations planning. Solar occultations using SOIR [6]

VEX: SCIENCE_CASE_ID_DESC: science case description text file ["see document SCIENCE_CASE_DESC.TXT in DOCUMENT directory"]

OBSERVATION_TYPE: observation type number as used during science definition. For SOIR [AC001A]

OBSERVATION_TYPE_DESCRIPTOR: pointer to the observation type description text file ["OBSERVATION_TYPE_DESC.TXT"]

Time related information

START_TIME: the time of data acquisition of the first record (in UTC)

e.g.[2006-08-09T01:30:53]

STOP_TIME: the time of data acquisition of the last record (in UTC)

e.g. [2006-08-09T01:31:42]

SPACECRAFT_CLOCK_START_COUNT: the value of the spacecraft clock at the beginning of data acquisition of the first record

e.g. ["1/0045451851.49184"]

 $\textbf{SPACECRAFT_CLOCK_STOP_COUNT:} \ the \ time \ on \ the \ spacecraft \ clock \ at \ the \ end \ of \ data \ acquisition \ of \ the \ last \ record$

e.g. ["1/0045451900.49183"]

Orbital information

ORBIT_NUMBER: spacecraft orbit during which this data were collected. Valid values are ["N/A"] during the CRUISE phase or the

value of the orbit (e.g.["103"]) during the VENUS phase.

ORBITAL_ECCENTRICITY: not used for SOIR
ORBITAL_INCLINATION: not used for SOIR
ORBITAL_SEMIMAJOR_AXIS: not used for SOIR
PERIAPSIS_ALTITUDE: not used for SOIR
PERIAPSIS_ARGUMENT_ANGLE: not used for SOIR



VEX-BIRA-AR-02 issue date: 18/04/13 issue number 007 Page 58 of 58

PERIAPSIS_TIME: not used for SOIR

SPACECRAFT_ORIENTATION: orientation vector of the spacecraft. The definition of the vector and the standard values are given via the

SPACECRAFT ORIENTATION DESC pointer

SPACECRAFT_ORIENTATION_DESC: pointer to a file containing information about the spacecraft orientation ["VEX_ORIENTATION_DESC.TXT"]

SPACECRAFT_POINTING_MODE: pointing mode of the spacecraft. The definition of the modes and the standard values are given via the

SPACECRAFT_POINTING_MODE_DESC pointer [INERT]

SPACECRAFT_POINTING_MODE_DESC: definition file of the different pointing modes of the spacecraft ["see document

VEX_POINTING_MODE_DESC.TXT in DOCUMENT directory"]

Geometrical information

SPACECRAFT_ALTITUDE: not used for SOIR

SPACECRAFT_SOLAR_DISTANCE: not used for SOIR

SUB_SPACECRAFT_LATITUDE: not used for SOIR

SUB_SPACECRAFT_LONGITUDE: not used for SOIR

SLANT_DISTANCE: not used for SOIR

VEX: OCCULTATION_ENTRY_TIME (PENS): time of penumbra start during sunset observation.

Example [2006-08-09T01:31:10]

VEX: OCCULTATION_EXIT_TIME (PENE): time of penumbra end during sunrise observation.

Example [2006-08-09T01:57:23]

Quality identification

DATA_QUALITY_ID: binary code describing in 7 bits the quality of the data. Example [1110101]

DATA_QUALITY_DESC: description file of the data quality of the SOIR instrument ["see document SOIR_DATA_QUALITY_DESC.TXT"]

in DOCUMENT directory"]

Instrument related information

INSTRUMENT_MODE_ID: observation mode of the SOIR instrument (taken from telemetry).

Examples [HOPPING], [PARAMETER_STEPPING], [WINDOW_STEPPING]

INSTRUMENT_MODE_DESC: pointer to the instrument mode description file ["INSTRUMENT_MODE_DESC.TXT"]

DETECTOR_ID: name of the instrument [SOIR]